## Chapter 9 Other Future Uses

## Table of Contents

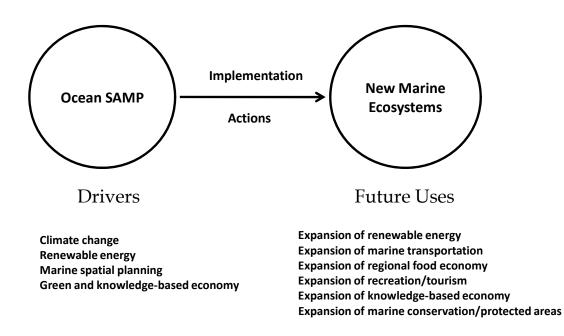
- Section 900. Introduction
- Section 910. Use for Mining
- Section 920. Use for LNG Facilities
- Section 930. Short Sea Shipping
- Section 940. Marine Conservation and Fisheries Enhancement
  - 940.1. Enhancing Marine Conservation
  - 940.2. Enhancing Marine Fisheries
    - 940.2.1. Placement of Artificial Reefs
    - 940.2.2. Enhancement of Recreational Fisheries
- Section 950. Biofouling Control by Shellfish Harvesting
- Section 960. Use for Aquaculture Developments
  - 960.1. Shellfish Aquaculture
  - 960.2. Finfish Aquaculture
  - 960.3. Seaweed Aquaculture
  - 960.4. Harvesting and Culture of Bioactive Compounds
- Section 970. Expansion of Ecotourism and Underwater Cemeteries
  - 970.1. Development of a Research and Education Center
- Section 980. Summary

References

### 900 Introduction

1. It has been recognized globally that there is a need to conserve ocean ecosystems and use ocean space as efficiently as possible, thus requiring planning for multiple uses of compatible activities, and the development of strategies to promote, enhance, and optimize the multiple uses in order to protect ocean ecosystems and conserve ocean space (Mee, 2006). Rhode Island has used SAMPs as innovative, ecosystem-based planning frameworks, each of which have unique policy drivers (Figure 1). Policy drivers will change over time and inform implementation actions for the future, multiple uses of ocean space as additional human interventions are considered. Adding new uses will continue changes to the natural, marine, and social ecosystems. The trajectory of these changes could result in a more vibrant, innovative, marine economy with compatible uses. This chapter is unlike others in this Special Area Management Plan (SAMP), as it not simply a compilation of and considerations of "findings of facts" about the SAMP region. Rather, this chapter explores opportunities for the future uses and conservation of the SAMP ocean area—the inner shelf—of Block Island and Rhode Island Sounds, and discusses the potentials of these to help develop and protect Rhode Island's ocean ecosystems and green economies. These possible future uses of the SAMP region are summarized in **Table 1** 

### Figure 1. Policy Drivers for the Ocean SAMP that will Lead to Implementation of Future Uses and Result in "New" Marine Ecosystems



2. The principles and practices of ecological engineering (Mitsch and Jorgesen, 2004) could be helpful as an overall design and implementation pedagogy to determine compatible, multiple uses of similar ocean space. Industrial ecology is another important idea as an organizing framework for the analysis of potential multiple uses which includes life cycle assessments and material flow accounting, as well as ecological economics. Engineering and ecological knowledge of processes occurring in the SAMP region will not be enough to move forward with social and policy changes for future uses. A participatory framework for the engagement of stakeholders, such as implemented during this Ocean SAMP process (Dalton, 2005), will need to be continued throughout implementation of the SAMP in order to ensure social, economic, and environmental compatibility. There will be a rapid turnover of ideas associated with new opportunities for future uses of the SAMP area. This will require a continuation of an organized, participatory stakeholder process as new uses are explored so that information can be shared constructively and systematically; and, over the longer term, informed decisions can be made, and potentially significant benefits for all stakeholders could be realized.

Future Uses	Potential Benefits	Management Considerations
Use for Mining	Local sources for aggregates, decreased mining and transportation costs	Economic viability vs. future alternatives questionable; Environmental conflicts due to habitat destruction
Use for LNG	Favorable economics; Well developed infrastructure in place; Offshore development viewed as safer	Environmental, safety & regulatory concerns; Increased ship traffic
Short Sea Shipping	Favorable economics & more efficient than land- based; Avoids land-based gridlock; New investments for R.I. ports	Increased sea vessel traffic; Increased underwater sound affecting marine mammals and fisheries; Conflicts with increased recreational uses; Increased security risks; Increased ecological risks from the spread of invasive species
Marine Reserves for Conservation	Ecosystem restoration; Enhanced biodiversity; Enhanced recreational opportunities; Increased education/research values	Space removed from extractive uses; Conflicts with fisheries interests
Marine Reserves for Fisheries Enhancement	Fisheries restoration & localized biodiversity increases; Enhanced recreational & education/research values	Space removed from extractive uses; Conflicts with fisheries interests

Table 1. Possible Benefits and Management Issues that Need to Be Considered for PossibleFuture Uses of the SAMP Region As Reviewed in this Chapter

Placement of Artificial Reefs for Fisheries Enhancement	Localized biodiversity increases; Can create upwellings and possible fisheries enhancement; Increased education/research values	Controversy over values to fisheries; Replacement costs high; New permitting & regulatory issues; Use conflicts
Shellfish Biofouling Control	Removes drag on offshore structures/towers; New sources of local seafood production; New marine economic development	Safety concerns due to the use of divers; Seafood safety & regulatory issues; Additional vessels present use conflicts
Submerged Shellfish Aquaculture	Local seafood production; Ecosystem benefits from improved habitats and water quality; Most economically viable form of aquaculture in R.I.; Replaces Canadian imports; New marine economic development	Conflicts with industrial use of alternative energy structures; New lease and regulatory issues arise in offshore areas; Regulatory changes needed due to scale of developments; Increased use conflicts, esp. vessel traffic
Submerged Finfish Aquaculture	Local seafood production; New marine economic development	Future competition with restored marine fisheries products; Regulatory changes needed; No finfish aquaculture infrastructure in R.I. or Southern New England; Concerns regarding environmental impacts; Use conflicts
Submerged Algae Aquaculture	Local seafood production; New developments of biotechnologies and bioactive compounds production; New marine economic development	Existing technologies untested; Ocean environment may be unsuitable; Economics unfavorable; New regulatory regime needs to be put into place
Enhanced Ecotourism	Recreation economy enhanced	Increased vessel traffic; Conflicts with commercial uses
Burials and Cemeteries	Land saved; New economic/tourism development	Displacement of benthic habitats; Space removed from extractive uses; New regulations & changes to existing regulations needed; Use conflicts
Desalinization	Buffer droughts; Conserve surface waters	Currently only economically feasible in desert areas; Discharges could impact marine ecosystems
Research and Education Center	Builds the innovation & knowledge-based economy; Attracts international/national cooperation & funding	Space removed from commercial uses; Sustainability of funding questionable; New institutional cooperation, coordination, logistics needed

#### 910 Use for Mining

1. Demands for sand and gravels for beach nourishment and construction (concrete) are increasing, especially from marine resources on the continental shelf as traditional, land-based sources of these materials have been reduced. This shift to the use of offshore resources will expand, especially in marine areas having large concentrations of glacial deposits (NOAA, 2009).

2. Aggregates in Rhode Island are largely locked up by the needs for subdivisions, or these resources are held in DEM parks or open spaces. Much of the sand on Rhode Island beaches currently comes from glacial materials found in upland sources and coastal lagoons. With sea level rise there will be a greater need for aggregates for coastal armoring projects, which could outstrip supply. However, other "soft" shoreline solutions could be alternatives to armoring which can compound shoreline erosion downstream.

3. There is currently no information concerning the amount of usable sand or gravel deposits, or other aggregated material, located within the SAMP study area. Efforts are being made to conduct sub-bottom profiling and monitoring of Block Island's inner shelf to investigate the geological structure and mineral distribution within the area (Boothroyd, 2009).

4. Potential impacts from offshore mineral mining include removal of substrates that serve as essential habitats for fish and invertebrates, creation of less productive marine benthic sites due to anoxia, release of harmful or toxic materials associated directly or indirectly with the mining process, burial of productive habitats during beach nourishment or other shoreline stabilization activities, and creation of harmful suspended sediment levels upon mineral extraction that can potentially have secondary and indirect adverse effects on fishery habitats at the mining sites and surrounding areas (NOAA, 2009).

#### 920 Use for Liquefied Natural Gas (LNG) Facilities

1. Natural gas is the fastest growing source of energy for consumption worldwide. Natural gas makes up about a quarter of all energy consumed in the United States every year (Foss, 2007a,b), with LNG accounting for  $\sim 2\%$  of U.S. natural gas supply (Foss, 2007a,b). Demand for natural gas in the United States has accelerated due to environmental concerns about other energy resources, rising natural gas prices, and the possibility of domestic shortages (Parfmok et al., 2004).

2. Natural gas is used in homes for heating and cooking, and can also be used to generate electricity. In locations where pipeline capacity from supply areas is expensive and use is highly seasonal, LNG storage can help reduce pipeline capacity commitments, and can be an important fuel during peak power periods (Energy Information Administration, 2003).

3. The physical properties of LNG allow for long-distance transport by ship and for local distribution by truck onshore. Liquefaction of natural gas also provides the opportunity to store it for use during high consumption periods close to demand centers, as well as in areas where geologic conditions are not suitable for developing underground storage facilities. In New

England underground storage is lacking, and LNG is a critical part of the region's supply during winter (Energy Information Administration, 2003). To meet these needs, new onshore and offshore LNG plants have been proposed for southern New England. Rhode Island receives all of its LNG from shore-based pipelines (there is one existing jurisdictional peak shaving site in Providence operated by Keyspan LNG, Inc.).

4. Current projects are expanding the capacity of existing pipelines into the Northeast (Gaul, 2009). This report indicates there are multiple recent projects in the Northeast (during 2008) to bring regasified natural gas to market from LNG import terminals, suggesting that domestic sources of natural gas supplies may now be able to meet projected future demands.

5. The U.S. has the largest number of LNG facilities in the world – 113 active facilities spread across the country with a higher concentration of the peak shaving and satellite facilities in the Northeast. Peak shaving is the most common use of LNG in the U.S. It is a way local electric power and gas companies or utilities store gas for peak demand that cannot be met via typical pipeline sources; this can occur during the winter heating season or for air conditioning during the summer months (Foss, 2007a). LNG is a hazardous liquid that, since 1959, has increasingly been transported by sea using specially designed ships (Spaulding et al., 2007). Ships are double-hulled and insulated to prevent leakage or rupture in an accident; typical carrier measures 900' in length, 140' in width and 36' draft, and costs \$160 million to build - similar in size to an aircraft carrier (Foss, 2007a).

6. The U.S. uses more energy than it produces and there are currently nine operating receiving terminals throughout the country (Center for LNG, n.d.). One of which is an offshore terminal located in Massachusetts Bay, 13 miles offshore from Boston – Northeast Gateway Deepwater Port, Excelerate Energy's second buoy-based offshore receiving terminal, which received its first shipment in May 2008. The physical infrastructure of Northeast Gateway consists of a dual submerged turret loading buoy (STL Buoy) system and an approximately 16 mile pipeline connecting into the existing HubLine pipeline. (excelerateenergy.com). LNG tankers unload their cargo at dedicated marine terminals which store and regasify the LNG for distribution to domestic markets. Offshore terminals regasify and pump the LNG directly into offshore natural gas pipelines (**Figure 2, example from Florida**), or may store LNG in undersea salt caverns for later injection into offshore pipelines

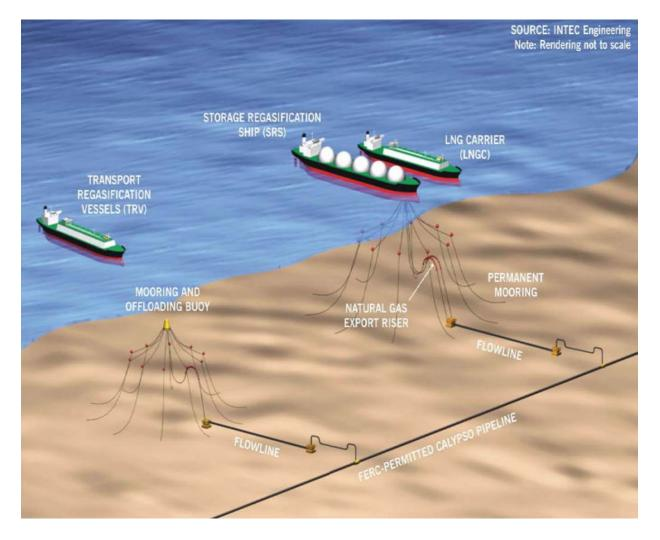
7. There are currently no existing or proposed offshore LNG terminals in Rhode Island. Import terminals have been proposed in coastal regions throughout the United States, including Mt. Hope Bay in Fall River, Mass. and Long Island Sound, New York, which would present various impacts within the Ocean SAMP study area around Block Island and in Rhode Island Sound.

8. Rhode Island waters could be affected by increased traffic from LNG tankers through Narragansett Bay and Rhode Island Sound, through the Ocean SAMP study area, by proposed offshore LNG facilities in Mount Hope Bay, Fall River, Mass. and in Long Island Sound, New York/Connecticut. Weaver's Cove Energy has proposed to build an offshore berth in coastal waters of Mount Hope Bay to serve as an offshore unloading dock and buried LNG transfer pipelines. The proposed LNG terminal location is one mile southwest of Brayton Point, Somerset, MA and one mile from shore; the channel would be dredged to accommodate LNG

vessel berthing and turning; four-mile LNG transfer lines would transfer imported fuel to storage tank at the FERC-approved terminal site (Kirkland, 2008).

9. There are safety concerns with offshore LNG. Spaulding et al. (2007) examined a partial spill due to an accident or a deliberate attack for an LNG tanker in Block island Sound, with the LNG spreading along the water, gradually evaporating, mixing with air until it could, potentially, catch fire. Depending on the direction of the wind and the size of the spill, they found harm could be substantial. Given these concerns, Spaulding has come up with a hypothetical new LNG terminal plan, for an offshore site in Block Island Sound, completing simulations and gathering information on similar proposals nationwide.

# Figure 2. Example of an offshore LNG facility proposed 8-10 miles off the coast of Florida by Suez Energy International (McGinnis, 2008).



Places	Projects	Descriptions
Boston Harbor, Mass.	AES Battery Rock LNG, AES Corp. (proposed)	11 million cubic metres per day facility in Boston Harbor
Gloucester, Mass.	Neptune LNG, the GDF Suez S.A. (Euronext:GSZ, GSZB)	Currently building an LNG facility off the coast of Gloucester, Mass. That would handle 11 million cubic metres per day
Cape Ann, Mass.	Northeast Gateway Project	Excelerate Energy owned terminal in Cape Ann, Mass. Received its first shipment in May 2008; capacity of 22.6 million cubic metres per day
Fall River, Mass.	Weaver's Cove LNG, Weaver's Cover Energy (proposed)	proposed 22.6 million cu m terminal in Mt. Hope Bay

10. Existing and proposed facilities in the Northeast region:

11. Potential impacts are: (a) increased marine traffic through Rhode Island Sound and around Block Island, (b) ecological disruption to fish populations, and whale migratory patterns, (c) decreased fisheries from the entrainment of fish eggs and larvae, and (d) habitat losses due to dredging and disposal for construction (Gallaway et al., 2007). In addition, there would be a limitation of use of waterways during ship transit due to the need for security zones.

12. In Massachusetts, Excelerate is operating a closed-loop system, where the water is recycled, mostly because the North Atlantic waters are too cold most of the time to vaporize the LNG. Each ship in this system will suck in less than 5 million gallons a day. Closed-loop systems might have impacts on fish eggs and larvae and impact overall production of the ecosystem because other species feed on the larvae and eggs. In addition, fishermen have opposed the terminal location on the grounds that the site is located in prime lobster and ground fishing areas.

## 930 Short Sea Shipping

1. Widely used in Europe, short sea shipping is the movement of goods domestically (usually containerized) aboard small vessels and barges, with the goal of reducing truck traffic on congested highways. Short sea shipping relies on small vessels rather than deep draft container ships. Instead of offloading containers at a large port and having them trucked along I-95, international shipments would instead arrive into a major port such as the Port of New York/New Jersey; then goods would be parceled out to smaller vessels and barges that would travel along the coast. Vessels would have roll-on-roll-off, 53 foot trailers. Smaller vessels and barges could carry hundreds of trailers and not require dredging for deep draft container ships.

2. There is great interest in short sea shipping (Institute for Global Maritime Studies, Tufts University, 2008) since: (a) Marine transportation systems are less expensive, and short sea ships could be powered by LNG; (b) The I-95 corridor faces gridlock by 2035 since no new upgrades for the highway system are planned over the next 20 years, and without any further improvements to the corridor, projected average daily traffic would be over 133,000, including

over 20,000 trucks. Virtually 100% of the highway's urban segments would be congested and congestion for non-urban corridors would increase from the current 26% to over 55%; (c) With the prediction that future cap and trade systems, short sea shipping would be more efficient, profitable and environmentally friendly (Institute for Global Maritime Studies, Tufts University, 2008); and (d) Hurricanes may become more frequent due to climate warming globally, especially in the Northeast (**see Climate Change Chapter**). A Category 3 northeast hurricane would cut off segments of both I-95 and Amtrack rail systems for substantial periods of time. In short, expansion of short sea shipping would create a redundant, more resilient, intermodal cargo transportation system.

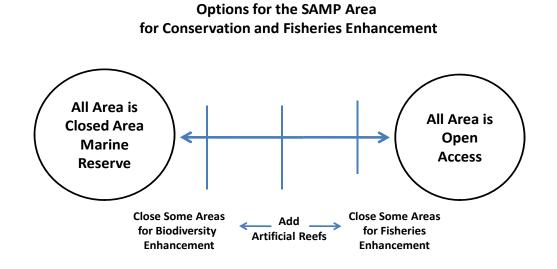
3. Total tonnage of cargo processed by the Port of New York/New Jersey, the major gateway for southern New England, has grown rapidly from 2004 to 2007 (USACE, 2004, 2007). The corridor between Boston, New York, and Washington DC has been proposed as an attractive region in which to develop short sea shipping routes due to the present and future projections of traffic congestion, the region's population density, and the availability of port facilities (Rhode Island Economic Monitoring Collaborative, 2007). Providence could serve as a central hub for short sea shipping (Rhode Island Economic Monitoring Collaborative, 2007; National Ports and Waterways Institute, 2004). The Quonset Business Park was awarded \$22.3 million in federal stimulus funds in 2010 to improve piers, roads, and rails, plus funds to install a crane in preparation for offshore wind development. Funds will allow development of the Port of Davisville to be developed as a short-sea shipping port that will accommodate shallow-draft barges loaded with containers from larger ports on the East Coast. The port's vision is to expand into the short sea shipping industry, and produce renewable energy. State officials estimate that new operations at the port could inject \$120 million into the RI economy and create up to 1,000 long-term jobs. Of course, commercial ocean traffic in the SAMP area may increase in the future if a short sea shipping industry develops in Rhode Island.

4. Potential impacts of additional short sea shipping are: (a) increased sea vessel traffic, (b) increased underwater sound affecting marine mammals and fisheries, (c) conflicts with increased recreational uses, (d) increased security risks, and (e) increased ecological risks from the spread of invasive species

## 940 Marine Conservation and Fisheries Enhancement

1. The SAMP region could, as a whole, or in part, contain designated areas for single use, multiple uses, or the entire area could be designated as a closed, no use area, or any number of mixtures of these options. **Figure 3** shows the wide range of options available reviewed here. The SAMP region could as a whole, or in part, be allocated into a range of completely no take areas (Marine Protected Areas or MPAs), an area of completely open access, or a mixture of these two with and without placement of additional structures (artificial reefs) which could have benefits for both marine conservation and marine fisheries. Reserves have also been used in combination with artificial reefs in a designed approach to enhance both marine ecosystems and fisheries.

Figure 3. A range of marine area management options exist for the SAMP area for biodiversity and fisheries enhancement. Options span the gamut from complete to partial closures, plus adding artificial reefs for biodiversity, recreation and commercial benefits.



# 940.1 Enhancing Marine Conservation

1. According to the World Conservation Union (IUCN), an MPA is "A clearly defined geographical space, recognized, dedicated and managed, through legal or other effective means, to achieve the long-term conservation of nature with associated ecosystem services and cultural values." (Laffoley, 2008). There are different types of MPAs: (a) reserves, (b) conservation areas, (c) parks, and (d) recreational management areas.

2. Marine reserves prohibit all extractive activities (removal of animals and plants and actions that alter habitats), except as needed for scientific monitoring. Examples of prohibited activities in marine reserves are fishing, aquaculture, dredging, and mining. In contrast, activities such as swimming, boating, and scuba diving are usually allowed (Sanchirico, 2000). Marine conservation areas prohibit damage, take, or possession of living or non-living marine resources for commercial or recreational purposes. Agencies may permit research, education, and recreational activities, and limited commercial and recreational harvests. Marine parks prohibit damage, take, or possession of living marine resources for commercial purposes. All other uses are allowed, including scientific collection, monitoring, public recreation, and

recreational fishing unless otherwise restricted. Marine parks prohibit commercial fishing but allow most recreational fishing. Marine parks allow restoration of indigenous ecological communities, improving ecosystem health and resilience with potential benefits for the larger marine ecosystems. Most coastal areas near population centers have been impacted anthropogenically to the point where the indigenous state of ecosystems is poorly understood. Designation of the SAMP area as a marine park would enable development of a novel understanding of the natural resilience and recovery potential of coastal ecosystems. In 2000, President Clinton issued a U.S. executive order calling for a national system of MPAs (EO 13158) and the establishment of a federal advisory committee on MPAs. The National Academy of Sciences (2001), the Pew Oceans Commission (2003), and a broad spectrum of scientists and conservation organizations have recommended designation of networks of protected areas as one of the essential tools for the preservation of threatened marine ecosystems, including no-take marine reserves.

# 940.2 Enhancing Marine Fisheries

1. MPAs have potential costs, benefits, and risks to marine fisheries, which have been summarized by Sanchirico (2000). Potential benefits are habitat improvement, increased numbers of larger, older, and more valuable fish, and larger fish stocks which could increase in harvests. Improvements to the environment and fisheries communities are thought to be a useful tool in the recovery of overfished stocks and enhancing the long-run sustainability of fisheries. MPAs have also been documented to produce beneficial "spillover effects" into non-protected areas. Rodwell et al. (2003) constructed predictive models based on habitat requirements of individual fish species and demonstrated specific contributions of habitat improvements to fisheries. They were able to show that improvements in habitat quality can increase biomass and catch levels, with the greatest benefits accruing to catch. Best results were achieved when locating the reserve where habitat can recover quickly once protected and where the area is not subject to other stresses such as pollution or sedimentation.

2. Most economic studies have failed to consider habitat quality improvement as an economic benefit of marine reserves (Sanchirico, 2000). Costs are related directly to the reduction in the area of fishable waters and the resulting displacement of fishing efforts. Risks of MPAs to fisheries have been identified. The main risk is that MPAs are fixed in space while fish stocks are mobile and the ocean environment is susceptible to major environmental changes and human impacts (e.g., climate shifts due to North Atlantic Oscillation [NAO] and El Nino-Southern Oscillation [ENSO] events, or human perturbations such as pollution, oil spills, etc.). For example, if an area is selected for closure due to its unique role in the life cycle of a fish stock, there is no guarantee that this habitat will continue to provide the necessary ecological services if affected by pollution or environmental change (Sanchirico, 2000).

3. The New England Fishery Management Council (NEFMC) is working to identify ocean areas in New England vulnerable to fishing gear. Browns Ledge in the Ocean SAMP planning area is one of seven areas that have been identified by the NEFMC habitat science team as an area vulnerable to mobile fishing gears.

4. Fisheries interests are concerned worldwide about the designation of MPAs. Changes in fishing operations following siting of an MPA poses risk to fishing interests. For example, in

response to area closures, boat captains might alter the configuration or design of their vessels to employ multiple gear types or might increase the number of trawls. In this example, increased effort or more detrimental practices could drive non-protected area fish stocks lower. MPAs could potentially affect one user group disproportionately (Holland, 2000). For example, if an MPA is sited nearshore, the inshore fleet could potentially incur the highest cost (i.e., direct loss of fishable waters), while the offshore fleet could receive most of the benefits. Approximately, 60% of the case studies and empirical analyses on the impacts of protected areas found them to have varying degrees of significant positive effects on abundance, size, and density (Sanchirico, 2000). Investigations on the views, perceptions and attitudes of commercial fishermen that influence support or opposition to marine protected areas have been accomplished (Stump and Kriwoken, 2006). Main concerns are the potential negative impact of additional MPAs in terms of resource sustainability and the long-term economic viability of fisheries. Fishermen support MPAs if they sustained or increased fish populations, supported research, allowed fishing in multiple use areas, and if multiple use areas contained small 'no-take' zones. Fishermen are concerned about the ability of the government to provide adequate MPA monitoring and compliance.

5. In Europe displacement of fishermen and certain types of fishing such as trawling by offshore energy structures has occurred due to insurance and safety concerns (see Fisheries Chapter). Fishermen have supported the creation and management of no-take zones to coincide with the energy facility developments in cases where the benefits for fisheries in adjacent waters have been demonstrated (Mee, 2006). It is important to be aware of the fact that fishermen displaced from areas that are closed to fishing may actually exert increased impacts on fish populations and the environments outside closed areas (Dinmore et al., 2003). Another possibility is that designation of no take zones for trawling may shift fishing pressure from one gear type (trawling) to others (fixed gears, recreational fishing).

6. The Nature Conservancy (TNC) is working with fishermen on California's Central Coast to develop environmentally sensitive fishing practices for harvesting groundfish. TNC's Central Coast Groundfish Project wishes to pioneer cutting-edge science, conservation tools and markets to encourage stewardship. TNC buys trawl-fishing permits and leases them back to fishermen, who are required to follow specific conservation practices. TNC is exploring similar approaches to provide incentives for fisheries conservation on the East Coast with a pilot planned for Maine (C. Littlefield, TNC, pers. communication).

# 940.2.1 Placement of Artificial Reefs

1. The post-glacial environment of the SAMP area has terminal moraines; which, when compared to other ocean areas offers a substantial amount of structure and "relief". Boulder fields in moraines are not suitable for development of windfarms, nor are they good areas for bottom trawling by groundfish fisheries. The moraines have been observed to contain high biodiversity, and although they are not trawled by mobile fishing gears are still fished by an array of fixed or transitory gears (traps, lines, pots, nets, etc., **see Fisheries Chapter**). Boulder fields in or outside of moraines are not suitable for development of offshore energy or other offshore structures, with sand/gravel areas are considered best. In such areas erosion at the base of turbines is a major consideration and is often countered by placement of either rock for

armoring and/or concrete mattresses or mats. Rock armor placed at the base of wind turbines effectively forms an artificial reef which is colonized by marine organisms.

2. In sand/gravel depositional areas artificial reefs have been placed to enhance marine fisheries by creating additional habitat for selected species and/or life stages (Blaxter, 2000; Sayer, 2001), for habitat restoration (Caddy, 1999), for protecting additional habitat from fishing gear impacts with access and/or effort restrictions (Wilson and Cook, 1998; Pitcher et al., 2000), or to alter local circulation patterns (and therefore energy flows of marine ecosystems) in order to promote new production and help mitigate impacts of offshore developments (Steimle et al., 2002; Sheehy, 2009, 2010). In Japan, artificial reefs are widely used and range from massive structures designed to force upwelling of deep, nutrient-rich waters to the surface to increase primary production and to increase fisheries, to smaller units designed to provide fish attraction or as substrate for algae and mollusk aquaculture (Morikawa, 1996).

3. Baine (2001) reviewed more than 90 published articles on artificial reefs worldwide to enhance fisheries management objectives. He identified more than 300 materials used for reefs, with concrete, rocks, stones and boulders the most common, but tires, trees and wrecks all used, with purposes are varied as support for fisheries management, habitat creation/protection, waste management, sport diving, and seaweed culture. For fisheries enhancement, designed materials and natural rock are recommended, and there is a wide range of designed reef modules are currently in use worldwide that have undergone extensive testing to document their predicted stability and life expectancy. Sheehy and Vik (1992) developed valuable ideas on how to increase the ecological value via use of ecological engineering of reefs to enhance ecological functions. Turpin and Bortone (2002) conducted an assessment of artificial reefs pre- and posthurricane to look for evidence for their potential use as fish refugia. Lighter materials were moved for distances of ~1000 m, while higher density materials were unaffected by the wave surge. Eklund (1997) studied the ecological processes limiting fish production in association with artificial reefs and concluded that it is possible to design and manage artificial reefs with the aim of promoting the development of benthic communities as possible forage species for important fisheries species by providing greater availability and heterogeneity of refuge space, which supports more fish. The most important findings were that: (1) artificial reefs increased habitat complexity, fish densities, species richness and diversity over the short-term, and gradually over time; (2) carrying capacities and catches per unit effort (CPUE) by numbers and weights, densities and biomasses were higher in artificial reefs than control areas (Baine, 2001). Wilson et al (2002) discussed the advantages of linking artificial reefs with the creation of marine reserves. Studies indicate that enhancing MPAs with artificial reefs can increase juvenile recruitment and enhance fisheries production (Bohnsack and Sutherland, 1985).

4. A continuous scientific debate has existed for more than 30 years on whether artificial reefs merely aggregate or actually increase fishery biomass (Bortone, 1998; Svane and Petersen, 2001). Artificial reefs can only increase fisheries where there is habitat limitation for a given species, and where the resources utilized by a fishery on new, artificial reef habitats would not have been used by that, or another fishery, in another location (Linley et al., 2007). Bohnsack et al. (1997) deemed it unlikely that an exploited species, where individuals are constantly removed from their habitat by fishing, will be habitat-limited; at least in terms of the habitat for individuals of a large enough size to enter the fishery. Simard (1996) concluded that in spite of

the massive investment Japan has made in artificial reef technology, only octopus productivity actually increased as a direct consequence of the construction of artificial reefs. In studies conducted over a 24-year period, Stephens and Pondella (2002) considered if artificial reefs in Southern California Bight acted as sources or sinks for fish by comparing annual densities of fish larvae from artificial reefs with control areas. They showed higher densities of larvae at the artificial reefs in comparisons to non-reef areas, indicating that mature artificial reefs contributed significantly to the fish larval pool, thereby acting as sources, and not sinks. Positive studies of marine fisheries enhancement by artificial reefs remain inconclusive, as local results cannot be generalized, and ecosystem processes cannot be assessed as systematic (Linley et al., 2007).

5. Surveys at offshore wind farms in Europe suggest an increased association of some commercial fisheries species with turbine towers (http://www.hornsrev.dk/Engelsk/default ie.htm). However, one important factor to consider is that the density of wind turbines needs to ensure that each is effectively independent and faces a non-turbulent air stream to attain maximum energy density. This results in turbines that are generally 0.5-1.0 km apart on the axis of the prevailing wind. This distance may increase if turbines increase in size. Wilhelmsson et al. (2006) investigated the potential of wind turbines off the southeast coast of Sweden to function as artificial reefs and alter fish assemblages. Fish abundances were greater near the turbines than in surrounding areas, but species richness and diversity were similar. Blue mussels and barnacles covered most of the submerged structures which offered good conditions for growth.

6. Researchers in Rhode Island have been investigating the use of artificial reefs for lobster enhancement, and for the recovery of lobsters from an oil spill, since the 1970's (Sheehy, 1982; Castro et al., 2001). More recently, demolition of the Jamestown Bridge created debris which was used to create two inshore artificial reefs, the Gooseberry Island and Sheep Point Reefs in 2006-2007.

7. Several types of designed artificial shelters for lobsters fabricated from concrete were deployed in several shallow sites off Point Judith to determine if the carrying capacity for lobster in sand bottom areas could be increased (Sheehy, 1976, 1977, 1982). Results indicated that the addition of lobster shelters significantly increased resident lobster populations, and that abundances were equal to or greater than those observed on good natural habitats. Shelter spacing had a significant effect on occupancy by lobsters, and that shelter orientation, with respect to predominant wave and current directions, affected the stability of the shelters on the bottom. Triple chamber shelters had the highest overall use and supported larger populations due to the compartmentalization. During studies all benthic life stages of the lobster were observed on and within the reefs. Significant seasonal variations in both lobster and other populations were also observed. Additional studies indicated that the addition of artificial shelters in areas devoid of natural shelter or substrate suitable for burrowing can significantly increase the abundance of lobsters. Sheehy (1982) stated that suitable sites for lobster reefs are limited, and that careful examinations of site factors, particularly maximum wave and current conditions, substrate, and available food resources, should be made prior to future construction.

8. Castro et al. (2001) investigated 6 experimental artificial reefs for hatchery reared lobsters in Narragansett Bay in 1997 using a before-after-control-impact design. Juvenile and adult lobster

densities at the reefs were significantly higher than the 2 control areas, and settlement of youngof-year lobsters also increased significantly. However, recoveries of hatchery-reared lobsters were poor. Field observations indicated possible behavior differences in the hatchery-reared lobsters that might have made them more susceptible to predation.

9. The Gooseberry Island Reef is located 1.5 miles south of Newport, RI, in ~80 feet of water while the Sheep Point Reef is located 1.1 miles east of Newport, RI in ~65 feet (Travisono, 2010). The objectives for the reefs were to offer sites for recreational angling and diving. Reef construction did not lead to any significant increase in bottom profile (G. Fugate, pers. communication). Pinckard (2009) evaluated the sites using bathymetry and side-scan sonar surveys, underwater photos, fish census, and conducted experimental reef habitat comparisons. Reefs had a "moderate degree of colonization" by encrusting organisms (e.g., hydroids, bryozoans, and mussels), lobsters, and various fish species (e.g., cunner and sea bass). Invasive species, including the tunicates *Didemnum* sp., *Botrylloides violaceus*, and *Ciona intestinalis*, were observed on the bridge debris. These findings raise the possibility that any additional structures such as artificial reefs or energy structures that are placed in RI's offshore waters—any additional artificial habitat—would be colonized by invasive tunicates (and other invasives such as macrophytic algae) in offshore areas (see Ecology Chapter). *Didemnum* sp. has been found to colonize extensive areas of Georges Bank gravel habitats (Valentine et al., 2006).

# 940.2.2 Enhancement of Recreational Fisheries

1. In the U.S., especially off of the small coastline of the state of Alabama in the Gulf of Mexico, artificial reefs ("reef balls") are used extensively to enhance sport, recreational fishing and diving, especially with respect to the use of abandoned oil rigs as artificial reefs (Kaiser, 2006). Enhancement of recreational fishing by placement of artificial reefs has been shown to be related to reef technology selection, site conditions, target species, and fishing communities. Site conditions, including water depth, substrate composition, wave, and currents determine the types of reef designs and materials suitable for deployment. Enhancement of recreational fishing has been most successful for species showing a strong affinity for structures and homing to sites. Workman et al. (2002) studied juvenile red snappers and found that they had homing capabilities to smaller artificial structures, concluding that their habitat requirements were met by the presence of these small structures, including shells and burrows. However, as fish grew larger they preferred larger and more complex structures. Recruitment to larger structures was, however, limited by the presence of larger fish. They concluded that the proximity of large artificial reefs to smaller structures influenced recruitment patterns. Marine recreational management areas have been designated in California in Morro Bay where recreational or commercial takes are not allowed in southern areas, but certain recreational and commercial takes are allowed in northern areas

# 950 Biofouling Control by Shellfish Harvests

1. Oil industry engineers are well aware of safety concerns due to continual build-up of large quantities of attached sessile marine organisms, especially masses of bivalve shellfish and barnacles which require regular removal to reduce stress on the platform legs and supporting cross members. Regular cleaning also allowed detection of structural cracks or weld failures. Design requirements developed by regulatory agencies and the American Petroleum Institute

require regular cleaning and control of biofouling loads as a safety measure to reduce the increasing environmental stresses (hydrodynamic loading from waves and currents) on offshore oil platforms.

2. In temperate areas, the subtidal biological community of oil platform legs (California: Richards et al., 2009) and wind towers (Sweden: Wilhelmsson et al., 2006) is dominated by mussels. Mussels outcompete earlier settlers such as tunicates and encrusting bryozoans (Bram et al., 2005). The biomass (g wet weight) of mussels at a depth of 12 m has been estimated (prior to cleaning) to reach up to 80% of the total wet weight of all attached invertebrates and macroalgae found at that depth on the platform (Page et al., in press). Mussel mats have been documented on southern California oil platforms to reach 4 ft (1.2 m) in thickness (Page and Hubbard, 1987).

3. Removal of this biofouling is a time-consuming and costly process for offshore operators, running into 100's of thousands of dollars per oil platform, depending on the time between cleanings, platform location, and surface area of the platform "jacket" (submerged structure) (Richards et al., 2009). Removal of biofouling is done by high pressure washers by divers contracted by offshore operators, and sends thousands of kilograms of mussels and other invertebrates to the sea floor, forming massive shell mounds. Accumulations on the seabed of mussels, barnacles and other marine debris (Hiscock et al., 2002) that attract scavengers such as crabs, lobsters, starfish, whelks, urchins, and numerous species of fish. Accumulations of debris also offer additional habitats (Love et al., 1999) that may make a contribution to local recruitment (Wilhelmsson et al., 2006).

4. The potential for mussel harvests from offshore structures and for mussel aquaculture has been evaluated as two of the best economic opportunities for multiple uses of offshore energy platforms themselves, and their lease areas (Linley et al., 2007; Richards et al., 2009). Mussels grow very rapidly on offshore oil platforms. Growth in California was reported to be among the highest recorded in the world, from at least 0.25 in (6 mm) to 0.5 in (13 mm) per month, reaching a size of 2 inches (50 mm) in 6 to 8 months (Richards and Trevelyan, 2001; Page et al. 2007).

5. Three California companies harvested mussels from the California oil platforms as a business and biofouling control strategy (Richards et al., 2009). The most successful was "ECOMAR" who over 20 years documented the business and environmental strategy plus developed all regulatory approvals for human consumption. ECOMAR estimated it harvested \$50-75,000 of shellfish per platform every 16-20 months (Meek, 1989). Between 1992 and 1997, mussel production rose in California from 84,822 kg to 213,642 kg with most production coming from southern California platform harvest. Development of shellfish harvesting as a biofouling control strategy and profitable business was a win-win situation for both the oil and gas industry and shellfish harvesting entrepreneurs, allowing oil platform operators to reduce or eliminate costs for cleaning stress-load biofouling communities off platform legs and crossbeams and entrepreneurs (harvesters) an opportunity to develop the human food market for a valuable shellfish.

## 960 Use for Aquaculture Developments

1. Aquaculture is defined as the farming of freshwater and saltwater organisms such as finfish, mollusks, crustaceans and aquatic plants under controlled conditions and with full ownership, in contrast to wild harvest or stock supplementation. It is estimated that aquaculture supplies about 47% of the fish and shellfish that is directly consumed by humans today (FAO, 2009). Ecological aquaculture plans, designs, develops, monitors and evaluates aquatic farming systems for food or non-food organisms that preserve and enhance the form and functions of the natural and social environments in which they are situated. Ecological aquaculture farms are "aquaculture ecosystems" (Soto et al., 2008; Costa-Pierce, 2008).

## 960.1 Shellfish aquaculture

1. Buck et al. (2005) have demonstrated that offshore aquaculture of shellfish (mussels, oysters, clams) may benefit from a number of advantages in comparison with inshore sites in terms of increased growth, increase in product quality, reduced levels of parasitic infections, etc. These benefits need to be considered against the increases in time, labor and logistical resources needed to access sites and difficulties in maintaining them in harsh offshore conditions. There may be more interest in pursuing offshore shellfish culture in future as many inshore sites suffer from user conflicts and/or become unavailable due to problems with water quality.

2. Concerns and constraints regarding the expansion of marine aquaculture are much different for fed and non-fed aquaculture. For non-fed, shellfish aquaculture there has been a convergence over the past 10 years or so around the notion that user conflicts in shellfish aquaculture can be solved so that is can expand due not only to new technological advances, but also due to a growing global science/NGO consensus that shellfish aquaculture can "fit in" in an environmentally and socially responsible manner into many coastal and offshore marine environments, many of which are already crowded with existing users (National Research Council, 2010). Included in this are: (i) development of submerged technologies for shellfish aquaculture such as longlines (Langan and Horton, 2003), modified rack and bag shellfish gear (Rheault and Rice, 1995), and upwellers for nursery stages of shellfish, some of which are placed unobtrusively under floating docks at marinas (Flimlin, 2002); (ii) scientific findings and reviews demonstrating the environmental benefits of shellfish aquaculture providing vital ecosystem and social services (National Research Council, 2010) such as nutrient removal (Haamer, 1996; Lindahl et al., 2005) and habitat enhancement (DeAlteris et al., 2004; National Research Council, 2010), (iii) research on natural and social carrying capacities for shellfish aquaculture, and sophisticated, collaborative work group processes (McKinsey et al., 2006; Byron et al., 2008); (iv) development and wide use by industry of best (and better) management practices (National Research Council, 2010); (iv) diversification of traditional wild harvest fishing/shellfishing families into shellfish aquaculture as part-time enterprises, breaking down barriers between fishing/aquaculture user communities; (v) publication of global comparisons with fed aquaculture indicating a strong movement in shellfish aquaculture global towards an adoption of ecological approaches to aquaculture at all scales of society (Costa-Pierce, 2008).

3. Shellfish aquaculture such as longlines (Langan and Horton, 2003) can be developed attached to offshore energy structures or within the leased areas. Food availability is vital to siting shellfish aquaculture, with rapid growth occurring at about 20 µg chlorophyll/liter, good growth

at around 2 µg chlorophyll/liter, and poor growth in waters where phytoplankton concentrations fall below 0.8 µg chlorophyll/liter (Hawkins et al., 1999). Site specific models are required to determine economic feasibility of shellfish aquaculture development and carrying capacities which describe hydrodynamics, primary production and seston availabilities and linking with feeding, metabolism, growth and population dynamics of each shellfish species, taking into account interrelations with other organisms that already exist (Dowd, 1997; Bacher et al., 2003) prior to the development and investment in an offshore shellfish aquaculture development in the OSAMP region. Maar et al. (2009) modeled biomass and growth of mussels on wind turbine foundations offshore in Denmark and found that mussels located higher up in the water column on turbine pillars had 7–18X higher biomass than those located on deeper in the water on the scour protection, and attributed this to an enhanced advective food supply. The high mussel biomasses created local 'hot spots' of biological activity and changed ecosystem dynamics. Model results were validated by field measurements.

4. The Woods Hole Oceanographic Institution and the Marine Biological Laboratory have both initiated pilot projects and experimental farms within the OSAMP planning region to test the economic and environmental viability of offshore mussel aquaculture. The results from these projects are forthcoming, and should provide guidance for the regulation and permitting of potential future offshore shellfish aquaculture ventures.

## 960.2 Finfish Aquaculture

1. Rhode Island has large seafood markets locally and for exports fresh fish. The largest distributor of frozen fish on the U.S. East Coast that supplies a national and global market is Seafreeze (Seafreeze, Ltd. 2009). Frozen fish are imported and exported from the Port of Davisville where Seafreeze is located. Seafreeze also supplies bait to both domestic and international longline fishing fleets.

2. Use of offshore energy sites for the development of finfish aquaculture is intuitively attractive and has received recent attention in Rhode Island and elsewhere (Buck et al., 2004; Mee, 2006; James and Slaski, 2006; Rhode Island Sea Grant, 2009). A detailed analysis of offshore aquaculture has been completed (James and Slaski, 2006) which concluded that economic, legal, environmental and technical constraints exist which must be overcome before investor confidence increases. The economic viability of offshore finfish aquaculture is highly dependent on external market forces that will likely drive the price of fish up in the long term – decreased supply from wild stocks, increased demand from consumers – thus potentially increasing the viability over time, but is also strongly dependent on the capital investment required for the new technologies that must be developed.

3. For offshore finfish aquaculture to develop within federal lease areas for offshore energy facilities, substantial legislative progress is required, some of which is already anticipated in H.R. 4363, The National Sustainable Offshore Aquaculture Act of 2009. Discussions around this legislation suggest that many issues relating to aquaculture uses of offshore leased areas will need further stakeholder agreement, and will require additional legislative and regulatory changes.

4. Offshore finfish aquaculture is also constrained by available species (salmon and to a much lesser extent, cod, are the only species with adequate hatchery and feed infrastructure in the region), and appropriate engineering and technology. Competition with land-based facilities is also an issue, and these facilities also avoid the legal/regulatory problems inherent in the development of commercial, offshore finfish aquaculture. Future opportunities exist with black sea bass (*Centropristis striata*) tautog or blackfish (*Tautoga onitis*) (Berlinsky et al., 2000; Howell et al., 2003; Perry et al., 2008).

5. Technical engineering advances in submergible, offshore cages with volumes 500 times or more greater than traditional surface, gravity cages have occurred. Submerged cages protect finfish from the stresses of wind, waves and currents generated by wind, tides and storms (Page, 2009). Submerging cages significantly reduces stresses on structures and such units will likely be necessary in offshore areas where significant wave heights exceed 2 m. However, in such locations depth will be a constraining factor and there will need to be sufficient depth such that a submerged structure will have adequate clearance from both the surface and the sea bed.

# 960.3 Seaweed Aquaculture

1. Commercial aquaculture of seaweeds has grown rapidly in the last decade and is now estimated to comprise 86% of total seaweed supplies worldwide, with a significant proportion supplied by Japan, where seaweed culture is the most productive and economically profitable form of aquaculture (FAO, 2009). Most seaweed aquaculture focuses upon high value export markets in Asia, with much research attention being given to future potential uses for seaweeds for the extraction of biotech/high value compounds.

2. Seaweeds settle where surfaces are available, generally within five hours of the release of spores, thus tides and wave action may restrict the potential colonization of novel surfaces which are beyond dispersal limits of spores. Evidence from offshore oil rigs show there is often good growth of kelps on these structures, and that it appears kelp spores may be robust enough to survive longer periods between release and settlement than some other species (Hiscock et al., 2002). In general seaweeds do not grow well on vertical surfaces, although slopes which are in excess of 20° from the vertical are suitable for colonization. Buck et al. (2004) have investigated several possible designs for seaweed rafts in association with offshore wind farms, testing different construction methods and mooring systems, developing a new offshore-ring system for the open ocean seaweed aquaculture which can sustain rough weather conditions (Buck and Buchholz, 2004). Mee (2006) expressed concerns with potential conflicts with wind farm operations and maintenance, how the system could be maintained, and seaweed harvested. Buck and Buchholz (2005) developed a modeling approach for the culture of Laminaria saccharina indicating that culture is feasible in high energy environments. In Japan a new culture method has been developed apparently able to withstand strong winds and large waves called the "modified triangular method". Reports state that it is an efficient and profitable seaweed aquaculture system in comparison with traditional mono-line culture methods (Linley et al., 2007). Bergman et al. (2001) suggest that synergies exist between seaweed aquaculture and fisheries could be developed and applied within offshore sites. In this research, seaweed aquaculture increased associated fish fauna in terms of abundance, species richness, and fish

community composition as a result of the additional habitat structure created, rather than the utilization of seaweeds as a direct food resource.

#### 960.4 Harvesting and Culture of Bioactive Compounds

1. Schmitt et al. (2004) studied fouling organisms on the legs of 7 oil platforms in the Santa Barbara Channel, California and found that invertebrates, such as sponges, tunicates, and bryozoans, which may contain potentially useful marine natural products were abundant on offshore oil platforms. Significant biological activity in the crude extracts of a number of species were found in their studies, some of which showed potential to be harvested and processed into new drugs for cancer treatments. However, significant variation found in the distribution, recruitment and growth of invertebrates among platforms, which suggested that factors such as location and temperature could affect the potential harvest of these organisms for use in the development of marine natural products.

#### 970 Expansion of Ecotourism and Underwater Cemeteries

1. Ecotourism is "responsible travel to natural areas that conserves the environment and improves the welfare of local people" (International Ecotourism Society). Ecotourism is the fastest growing sector of tourism at  $\sim$ 26-34% per year (Honey, 2010)

2. Offshore renewable energy structures may enhance marine tourism into the future by attracting recreational boaters, charter boat clients, cruise ship passengers, and other visitors (Minerals Management Service 2007). Land-based wind farms across North America have received significant interest from tourists. Palm Springs, California windfarms receive an estimated 12,000 tourists visit each year, wind farms have seen the number of visitors requesting tours climb. More information on this topic is presented in the "Recreation and Tourism" chapter of the SAMP. Offshore wind farms have increased tourism in the U.K., Denmark (wind farm at Middelgrunden, near Copenhagen), and Ireland (Arlow Offshore Wind Power Plant, see http://www.ceoe.udel.edu/WindPower/docs/arklow infosheet final.pdf). A British Wind Energy Association study (BWA, 2006) indicated that tourism increased at UK destinations adjacent to offshore wind farms, to the point that Visitor Centers had been developed at some of these sites. In Denmark, a study found that tourism in areas near wind farms had increased by 25% after project completion (Golubcow, 2006). Flynn and Carey (2007) in a study examining the potential economic impacts of an offshore windfarm to South Carolina assumed that 5,000 tourists a year would visit a farm after construction, with each paying an average \$100 per sightseeing trip, generating \$500,000 annually.

3. Burial at sea services and locations are changing rapidly, and underwater cemeteries are growing in popularity. Traditionally in the U.S., ashes have to be scattered at least 3 miles (4.8 km) from shore, and bodies can be given to the sea if the location is at least 600 feet (200 m) deep. Special regulations may also apply to the urns and coffins. Local laws may differ; for example, in the Great South Bay, New York it is legal to drop ashes right from the dock. Underwater cemeteries are being constructed. Ashes of the deceased are mixed with concrete. Concrete blocks are dropped to the seafloor to form artificial reefs. Cremated remains are mixed to form different reef structures and columns. The Neptune Memorial Reef, also known as the

Atlantis Memorial Reef, is an underwater cemetery located 3.25 miles off the coast of Key Biscayne, Florida. It is the world's largest man-made artificial reef (covering over 56,000 m<sup>2</sup> of seafloor). Phase I of the underwater cemetery holds an estimated 850 remains, with a goal of accommodating at capacity more than 125,000 remains. The Neptune Memorial Reef is designed as both an artificial reef and as "a destination for divers".

## 970.1 Development of a Research and Education Center

1. There are no offshore wind farms in the USA, and no offshore research and education centers that can investigate and conduct field-based experimental projects to monitor the construction, performance and environmental interactions of offshore renewable energy developments. There are substantial opportunities to investigate the interactions between potential multiple uses of ocean observations (for example, Northeastern Regional Association of Coastal Ocean Observing Systems [NERACOOS], fisheries, aquaculture, reserves, and the ecological, economic, social and technological interactions. It is ventured that a permitted, marine technology research park in an ocean area could attract considerable federal, industry and state funding. The State of Rhode Island, URI and windfarm developer have discussed that one or two of the commercial Block Island wind turbines could be used as "research" turbines. Extension of turbine use to allow use of a portion of the lease area would make progress toward establishment of an research and development area.

2. Some marine scientists have touted the considerable ancillary benefits of increases in nonconsumptive use values for research, education, diving, photography, tourism, and conservation of marine biodiversity (Bohnsack 1993; Sobel 1993). Numerous research and development innovations could occur, including measurements of productivity and economic impacts following deployment of artificial reefs (Bohnsack and Sutherland, 1985); experimental development of finfish, shellfish and seaweed aquaculture offshore in lease areas (Buck et al., 2004; Rhode Island Sea Grant, 2009); and the use of artificial structures that alter nutrient regeneration mixed with aquaculture. Use of ecological design and engineering principles and practices could allow design optimization of energy generation, seafood production, biodiversity, and marine ecosystem health in a research and education center could potentially benefit all stakeholders. In addition, scientific research could include the development of additional tools for understanding ecosystem function and the impacts of human activities as few such areas exist in New England ocean waters. As such, it is difficult to form a complete understanding of ocean ecosystems and the impacts of various existing (and potential new) stressors.

3. One model for Rhode Island is an innovative R&D strategy recently announced in Ireland at a recent meeting titled, "Harnessing Ireland's Potential as a European and Global Centre for Ocean Technology". Ireland plans to develop 10 "Ocean Innovation Test Platforms" that will allow companies to form partnerships in order to test new concepts, equipment, technologies, and solutions in real-life situations. Called "SMARTOCEAN Innovation Clusters", they seek to target newly emerging niche markets (marine renewable energy, environmental monitoring, and water management), as well as established markets ( oil and gas, aquaculture, maritime transport, tourism, coastal erosion) to develop innovative and competitive production systems and service models and target both niche and high value markets.

#### 980 Summary

The SAMP planning region faces the following challenges and potential threats in the near-term (10 years) which will require consideration of new or revision of existing policies by the CRMC. Short sea shipping is likely to develop rapidly in the region which will increase marine traffic and add to the potential for increased, dispersed pollution inputs to the area. Development of offshore LNG buoys is unlikely in the near-term as southern Rhode Island has no land-based LNG storage infrastructure (exists only in Providence). Aquaculture operations proposing to use offshore energy structures such as wind turbines is unlikely in the near-term since design standards for turbines in the region do not yet exist. Studies will be required to measure impacts of storms and possible hurricanes which will require longer-term monitoring of stresses and wind/wave forcing using load cells, etc. Options for harvesting biofouling and mussels for food and bioactive products and to remove stresses through development of private partnerships such as developed by Ecomar, Inc. for oil/gas structures appear feasible in the near-term, but will require additional policy and legal studies. Placement of artificial reefs for commercial and recreational fishing and biodiversity enhancement is feasible, but studies would be needed to ascertain the site-specific effects and concerns over range extensions of invasive species to the offshore. Development of the SAMP region for additional ecotourism and even for underwater cemeteries and burials is likely in the near-term, which will lead to increased vessel traffic, recreational use, and the need for new policies for burials.

## **References**

Bacher, C., P., Duarte, J. Ferreira, M. Héral and O. Raillard. 1998. Assessment and comparison of the Marennes-Oléron Bay (France) and Carlingford Lough (Ireland) carrying capacity with ecosystem models. Aquat. Ecol., 31: 379–394.

Baine, M. 2002. The North Sea rigs-to-reefs debate. ICES Journal of Marine Science 59: S277-S280.

Berlinsky, D., Watson, M., Nardi, G. and Bradley, T.M. 2000. Aquaculture of black sea bass (*Centropristis striata*): Investigation of selected parameters for larval and juvenile growth. J. World Aquaculture Soc. 31(3): 426-435.

Blaxter, J. 2000. The enhancement of marine fish stocks. Advances in Marine Biology 38: 1-54.

Bohnsack, J. A. 1993. Marine Reserves: They enhance fisheries, reduce conflicts, and protect resources. Oceanus (Fall): 63-71.

Bohnsack, J. and D. Sutherland. 1985. Artificial reef research – a review with recommendations for future priorities. Bulletin of Marine Science 37: 11-39

Bohnsack, J., J. Ecklund, A. Szmant. 1997. Artificial reef research: is there more than the attraction-production issue. Fisheries 22: 14-16

Boothroyd, J. 2009. Personal communications on the glacial geology of southeastern New England.

Bortone, S. 1998. Resolving the attraction-production dilemma in artificial reef research: some yeas and nays. Fisheries 23: 6-10

Bram, J.B., H.M. Page, and J.E. Dugan. 2005. Spatial and temporal variability in early successional patterns of an invertebrate assemblage at an offshore oil platform. J. Mar. Exp. Biol. Ecol. 2:223-237.

Buck, B., G. Krause and H. Rosenthal. 2004. Extensive open ocean aquaculture development within wind farms in Germany: The prospect of offshore co-management and legal constraints. Ocean and Coastal Management 47: 95–122.

Buck, B. and C. Buchholz. 2005. Response of offshore cultivated *Laminaria saccharina* to hydrodynamic forcing in the North Sea. Aquaculture 250: 674-691.

British Wind Energy Association). 2006. The Impact of Wind Farms on the Tourist Industry in the UK. Prepared by the British Wind Energy Association for the All-Party Parliamentary Group on Tourism. Online at <a href="http://www.bwea.com/pdf/tourism.pdf">www.bwea.com/pdf/tourism.pdf</a>

Byron, C., D. Alves, D. Bengtson, R. Rheault, and B. Costa-Pierce. 2008. Working towards consensus: application of shellfish carrying capacity in management of Rhode Island aquaculture. ICERS Session on Ecological carrying Capacity in Shellfish Culture, Halifax, N.S., Canada http://www.ices.dk/iceswork/asc/2008/themesessions/Theme%20synopses/H-list-ed.pdf

Caddy, J. 1999. Fisheries management in the twenty-first century: will new paradigms apply? Reviews in Fish Biology and Fisheries 9: 1-43

Castro, K., J.S. Cobb, R. Wahle, and J. Catena. 2001. Habitat addition and stock enhancement for American lobsters, *Homarus americanus*. Marine and Freshwater Research 52(8): 1253-1261

Center for LNG. n.d. http://www.lngfacts.org/

Costa-Pierce, B. 2002. Ecology as the paradigm for the future of aquaculture, In: Ecological Aquaculture: The Evolution of the Blue Revolution, ed. B.A. Costa-Pierce, pp. 339-372. Blackwell Science, Oxford, U.K.

Costa-Pierce, B. 2008. An ecosystem approach to marine aquaculture: A global review. In: Building An Ecosystem Approach to Aquaculture, ed. D. Soto pp. 81-116. FAO Fisheries and Aquaculture Proceedings 14. FAO, Rome, Italy.

Dalton, T. 2005. Beyond biogeography: a framework for involving the public in planning of U.S. Marine Protected Areas. Conservation Biology 19: 1392–1401.

DeAlteris, J., Kilpatrick, B., & R. Rheault. 2004. A comparative evaluation of the habitat value of shellfish aquaculture gear, submerged aquatic vegetation and a non-vegetated seabed. J. Shellfish Res. 23: 867-874.

Dinmore, T., D. Duplisea, B. Rackham, D. Maxwell and S. Jennings. 2003. Impact of a largescale area closure on patterns of fishing disturbance and the consequences for benthic communities ICES Journal of Marine Science 60:371-380.

Dowd, M. 1997. On predicting the growth of cultured bivalves. Ecol. Model., 104: 113–131.

Eklund, A. M. 1997. The importance of post-settlement predation and reef resources limitation on the structure of reef fish assemblages. Proceedings of the 8th International Coral Reef Symposium, 2: 1139–1142.

Energy Information Administration. 2003. U.S. LNG Markets and Uses: June 2004 Update http://www.eia.doe.gov/pub/oil\_gas/natural\_gas/feature\_articles/2004/lng/lng2004.pdf

Honey, M. 2010. Responsible tourism: growth and trends. http://www.sustainabletourismlab.com/Responsible%20Tourism%20%20Growth%20&%20Tren ds.swf Accessed July 13, 2010.

Louisiana Sea Grant College Program. 20<sup>th</sup> International Conference of The Coastal Society. http://www.laseagrant.org/pdfs/JFarrell\_DemandLNG.pdf

FAO (Food and Agriculture Organization). 2009. The State of World Fisheries and Aquaculture 2008. Rome: Fisheries Department, Food and Agriculture Organization of the United Nations.

Flimlin. G. 2002. Nursery and growout methods for aquacultured shellfish. Northeast Regional Aquaculture Center Publication No. 00-002.

Flynn, R. and R. Carey. 2007. The Potential Economic Impact of an Off-Shore Wind Farm to the State of South Carolina. The Strom Thurmond Institute, Clemson University, Clemson, S.C. http://www.strom.clemson.edu/publications/flynn/Wind\_Farm\_Impact.pdfoffshore

Foss, M. 2007a. Introduction to LNG: An overview of liquefied natural gas (LNG), its properties, organization of the LNG industry and safety considerations. Center for Energy Economics, Bureau of Economic Geology, The University of Texas at Austin. January, 2007. http://www.beg.utexas.edu/energyecon/lng/documents/CEE\_INTRODUCTION\_TO\_LNG\_FIN AL.pdf

Foss, M. 2007b. Offshore LNG Receiving Terminals: A Briefing Paper from the Guide to Commercial Frameworks for LNG in North America. Center for Energy Economics, Bureau of Economic Geology, The University of Texas at Austin. http://www.beg.utexas.edu/energyecon/lng/documents/CEE\_offshore\_LNG.pdf

Gallaway, B., J. Gazey, J. William, J. Cole and R. Fechhelm. 2007. Estimation of Potential Impacts from Offshore Liquefied Natural Gas Terminals on Red Snapper and Red Drum Fisheries in the Gulf of Mexico: An Alternative Approach. Transactions of the American Fisheries Society 136: 655-677. Gaul, D. and L. Young. 2003. U.S. LNG Markets and Uses: June 2003 Update. Energy Information Administration, Office of Oil and Gas. http://www.eia.doe.gov/pub/oil\_gas/natural\_gas/feature\_articles/2004/lng/lng2004.pdf

Gaul, D. 2009. Expansion of the U.S. natural gas pipeline network: additions in 2008 and projects through 2011. Office of Oil and Gas Energy Information Administration, Washington, DC.

http://www.eia.doe.gov/pub/oil\_gas/natural\_gas/feature\_articles/2009/pipelinenetwork/pipelinen etwork.pdf Accessed on July 17, 2010.

Golubcow, M. 2006. Tourism That Blows. Atlantic City Weekly (August 9, 2006).

Haamer. J. 1996. Improving water quality in a eutrophied fjord system with mussel farming. Ambio 25:356-362.

Hawkins, A., M. James, R. Hickman, S. Hatton, S. and M. Weatherhead. 1999. Modelling of suspension-feeding and growth in the green-lipped mussel Perna canaliculus exposed to natural and experimental variations of seston availability in the Marlborough Sounds, New Zealand. Marine Ecology Progress Series 191: 217-323.

Hiscock, K., H. Tyler-Walters, and H. Jones. 2002. High level environmental screening study for offshore wind farm developments – marine habitats and species project. Report no. W/35/00632/00/00. Report to The Department of Trade and Industry. Marine Biological Association, Plymouth, U.K.

Holland, D.S. 2000. A bioeconomic model of marine sanctuaries on Georges Bank. Can. J. Fish. Aquat. Sci. 57:1307-1319.

Howell, R.A., Berlinsky, D.L. and Bradley, T.M. 2003. The effects of photoperiod manipulation on the reproduction of black sea bass, *Centropristis striata*. Aquaculture 218: 651-669.

Institute for Global Maritime Studies. 2008. America's Deep Blue Highway. How Coastal Shipping Could reduce Traffic Congestion, Lower Pollution, and Bolster National Security.

James, M. and R. Slaski. 2006. Appraisal of the opportunity for offshore aquaculture in UK waters. Report of Project FC0934, commissioned by Defra and Seafish from FRM Ltd., 119 pp.

Kaiser, M. 2006. The Louisiana artificial reef program. Marine Policy 30: 605-623.

Kirkland, J. 2008. Rhode Island AG urges FERC to broaden review of Weaver's Cove LNG import plan. July 14, 2008. http://o-www.lexisnexis.com.helin.uri.edu/us/lnacademic/results/docview/docview.do?docLinkInd=true &risb=21\_T8124690090&format=GNBFI&sort=RELEVANCE&startDocNo=1&resultsUrlKey =29\_T8124690093&cisb=22\_T8124690092&treeMax=true&treeWidth=0&csi=7991&docNo=1

Laffoley, D. d'A. 2008. Towards Networks of Marine Protected Areas. The MPA Plan of Action for IUCN's World Commission on Protected Areas. IUCN WCPA, Gland, Switzerland.

Langan. R. and Horton. C. 2003. Design, operation and economics of submerged longline mussel culture in the open ocean. Bull. Aquacul. Assoc. Canada 103(3):11-20.

Lindahl. O., Hernroth. B., Kollberg. S., Loo. O., Rehnstam-Holm. A., Svensson. J., Svensson. S. and Syversen. U. 2005. Improving marine water quality by mussel farming: A profitable solution for Swedish society. Ambio 34:131-138.

Linley, E., T. Wilding, K. Black, A. Hawkins and S. Mangi. 2007. Review of the reef effects of offshore wind farm structures and their potential for enhancement and mitigation. Report from PML Applications Ltd and the ScottishAssociation for Marine Science to the Department for Business, Enterprise and Regulatory Reform (BERR), Contract No: RFCA/005/0029P

Love, M. and D. Schroeder. 2006. Ecological performance of OCS platforms as fish habitat off California. MMS OCS Study 2004-005. Marine Science Institute, University of California, Santa Barbara, California. MMS Cooperative Agreement Number 1435-01-03-CA-72694.

Maar, M., K. Bolding, J. Kjerulf Petersen, J. Hansen and K. Timmermann 2009. Local effects of blue mussels around turbine foundations in an ecosystem model of Nysted off-shore wind farm, Denmark. Journal of Sea Research 62: 159-174.

Marcus, H. 1979. Offshore alternative for LNG terminals. Energy Citations Database. Gas Ind., Nat. Gas Ed.; Vol. 24:8. U.S. Department of Energy. http://www.osti.gov/energycitations/product.biblio.jsp?query\_id=2&page=0&osti\_id=69827

McGinnis, D. 2008. Calypso LNG fueling Florida's growth. http://www.calypsodwp.com/docs/CalypsoDWP\_Presentation5-28-08.pdf

McKinsey, C. W., H. Thetmeyer, T. Landry, W. Silvert. 2006. Review of recent carrying capacity models for bivalve culture and recommendations for research and management. Aquaculture 261(2): 451-462.

Mee L. 2006. Complementary benefits of alternative energy: suitability of offshore wind farms as aquaculture sites. Report to Seafish Project ref No: 10517. 36pp.

Meek, R. 1989. Mariculture on offshore development and production platforms. Pp.139-141. In: V.C. Reggio (comp.), Petroleum Structures as Artificial Reefs: A Compendium. Fourth International Conference on Artificial Habitats for Fisheries; Rigs-to-Reefs Special Session, Miami, FL. Nov. 2, 1987. U.S. Dept. Interior, MMS, Gulf of Mexico OCS Regional Office, OCS Study MMS 89-0021.

Mitsch, W. and S.E. Jørgensen. 2004. Ecological Engineering and Ecosystem Restoration. John Wiley and Sons, Inc., New York

Morikawa, T. 1996. Status and prospects on the development and improvement of coastal fishing ground International Symposium on Marine Ranching in Ishikawa, Kanazawa, Ishikawa Prefecture, Japan

National Research Council. 2010. Ecosystem Concepts for Sustainable Bivalve Mariculture. Committee on Best Practices for Shellfish Mariculture and the Effects of Commercial Activities in Drakes Estero, Pt. Reyes National Seashore, California. 2010. National Research Council, Washington, D.C. 147pp.

National Ports and Waterways Institute. 2004. The Public Benefits of The Short-Sea Intermodal System. University of New Orleans, Louisiana.

NOAA (National Oceanographic Atmospheric Administration). 2009. NOAA Technical Memorandum NMFS: Impacts to Marine Fisheries from Nonfishing Activities in the Northeastern United States. 163-164 p. http://www.nefsc.noaa.gov/publications/tm/tm209/ch6.pdf

Page, H.M. and D.M. Hubbard. 1987. Temporal and spatial patterns of growth in mussels Mytilus edulis on an offshore platform: relationships to water temperature and food availability. J. Exp. Mar. Biol. Ecol. 111:159-179.

Page, H. M., C. S. Culver, J. E. Dugan and B. Mardian. 2007. Oceanographic gradients and patterns in invertebrate assemblages on offshore oil platforms. ICES Journal of Marine Science. 65: 851-861.

Page, H.M., J.E. Dugan, and F. Piltz, (in press). Chapter 18. Fouling and antifouling in oil and other offshore Industries, p. 252-246. In: S. Dürr and J. Thomason (eds.) Biofouling. Wiley-Blackwell.

Palti, L. 2008. Offshore LNG Terminals Gaining Traction, Both in US and Abroad. Natural Gas Week. July 21, 2008, LexisNexis Academic. http://0-www.lexisnexis.com.helin.uri.edu/us/lnacademic/results/docview/docview.do?docLinkInd=true &risb=21\_T8125268765&format=GNBFI&sort=RELEVANCE&startDocNo=1&resultsUrlKey =29\_T8125268769&cisb=22\_T8125268768&treeMax=true&treeWidth=0&csi=253166&docNo =2

Parfomak, Paul.W; Flynn, Aaron M. 2004. Liquefied Natural Gas (LNG) Import Terminals: Siting, Safety and Regulation. CRS Report for Congress. May 27, 2004. Congressional Research Service, The Library of Congress. University of Maryland School of Law. Thurgood Marshall Law Library.

http://www.law.umaryland.edu/marshall/crsreports/crsdocuments/RL3220505272004.pdf

Perry, D., G. Klein-MacPhee and A. Keller. 2008. Early induction of spawning of tautogs and comparison of growth rates of larvae from early and normally spawned broodstocks. North American Journal of Aquaculture 70: 365-369.

Pinckard, N. 2009. Recolonization and ecological succession of benthic communities at Rhode Island Sound artificial reefs. Rhode Island Natural History Survey 13<sup>th</sup> Annual Conference, Quonset, RI. http://www.rinhs.org/wp-content/uploads/2009-conference-abstracts.pdf

Pitcher, T., R. Watson, N. Haggan, S. Guenette, R. Kennish, U. Sumaila, D. Cook, K. Wilson and A. Leung. 2000. Marine reserves and the restoration of fisheries and marine ecosystems in the South China Sea. Bulletin of Marine Science 66: 543-566

Rheault, R. & M. Rice. 1995. Transient gear shellfish aquaculture. World Aquaculture 26(1): 26–31.

Rhode Island Economic Monitoring Collaborative. 2007.

Rhode Island Sea Grant. 2009. The Ecology of Marine Wind Farms: Perspectives on Impact Mitigation, Siting, and Future Uses. 8th Annual Ronald C. Baird Sea Grant Science Symposium, November 2-4, 2009, Newport, R.I http://seagrant.gso.uri.edu/baird/2009/index.html

Richards, J.B. and G.Trevelyan. 2001. Aquaculture: culture of mussels. Pp. 496-499. In: Leet, W., C. Dewees, R. Klingbile, and E. Larson (eds.) California's living marine resources: a status report. University of California, ANR Publication #SG01-11.

Richards, J.B., C.S. Culver, and C. Fusaro. 2009. Shellfish Harvest as a Biofouling Control Strategy on Offshore Oil and Gas Platforms: Development of a profitable, symbiotic marine business in southern California. Presented at: The Ecology of Marine Wind Farms: Perspectives on Impact Mitigation, Siting, and Future Uses. 8th Annual Ronald C. Baird Sea Grant Science Symposium, November 2-4, 2009, Newport, R.I

Rodwell, L. E. Barbier, C. Roberts and T. McClanahan. 2003. The importance of habitat quality for marine reserve—fishery linkages. Canadian Journal of Fisheries and Aquatic Sciences. 60:171–181.

Sanchirico, J.N. 2000. Marine Protected Areas as Fishery Policy: A Discussion of Potential Costs and Benefits. Resources for the Future, 1616 P Street, NW Washington, D.C. 20036

Sayer, M. 2001. Fisheries: artificial fishery manipulation through stock enhancement or restoration. In: Steele J, Thorpe S, Turekian K (eds) Encyclopedia of Ocean Sciences. Academic Press, London.

Schmitt, R.J., R.S. Jacobs, H.M. Page, J.E. Dugan, L. Wilson, S.D. Gaines and S.A. Hodges. 2006. Advancing marine biotechnology: use of OCS oil platforms as sustainable sources of marine natural products. MMS OCS Study 2006-054. Coastal Research Center, Marine Science Institute, University of California, Santa Barbara, California. MMS Cooperative Agreement Number 14-35-0001-31063. 45 pages.

Seafreeze Ltd. 2009. Seafreeze, Ltd. Available online at http://www.seafreezeltd.com

Sheehy, D. 1976. Utilization of Artificial Shelters by the American Lobster (*Homarus americanus*). Journal of the Fisheries Research Board of Canada 33: 1615-1622.

Sheehy, D.J. 1977. A study of artificial reefs constructed from unit shelters for the American lobster (*Homarus americanus*). Ph.D. Dissertation, Graduate School of Oceanography, University of Rhode island, Narragansett, R.I.

Sheehy, D. 1982. The use of designed and prefabricated artificial reefs in the United States. Marine Fisheries Review 44: 4-15.

Sheehy, D. 2009. Constructed reefs for mitigation and fishery enhancement in marine wind farm development. Presented at: The Ecology of Marine Wind Farms: Perspectives on Impact Mitigation, Siting, and Future Uses. 8th Annual Ronald C. Baird Sea Grant Science Symposium, November 2-4, 2009, Newport, R.I. http://seagrant.gso.uri.edu/baird/2009/abstracts/sheehy.pdf

Sheehy, D.J. and S.F. Vik. 1992. Developing Prefabricated Reefs: An Ecological Engineering Approach. In: Restoring the Nation's Marine Environment, G.W. Thayer, ed., Maryland Sea Grant, College Park, MD.

Sheehy, D.J and S.F. Vik. 2010. The role of constructed reefs in non-indigenous species introductions and range expansions. Ecological Engineering 36: 1–11.

Simard, F. 1996. Socio-economic aspects of artificial reefs in Japan. In: Jensen AC (ed) First European Artificial Reef Research Network Conference. Southampton Oceanography Centre, Ancona, Italy, pp 233-240.

Sobel, J. 1993. Conserving Biological Diversity Through Marine Protected Areas. *Oceanus* (Fall): 19-26.

Soto, D. and 21 co-authors. 2008. Applying an ecosystem-based approach to aquaculture: principles, scales and some management measures. In: Building an ecosystem approach to aquaculture. Eds. D. Soto, J. Aguilar-Manjarrez and N. Hishamunda. Rome: FAO Fisheries and Aquaculture Proceedings 14. FAO, Rome.

Spaulding, M., C. Swanson, K. Jayko and N. Whittier. 2007. An LNG release, transport, and fate model system for marine spills. Journal of Hazardous Materials 140(3): 488-503.

Spaulding, M. 2005. Siting of Synergetics LLP Offshore LNG facility in Block Island Sound, RI. University of Rhode Island.

Steimle, F., K. Foster, R. Kropp, and B. Conlin. 2002. Benthic macrofauna productivity enhancement by an artificial reef in Delaware Bay, USA. ICES Journal Marine Science 59:S100-S105.

Stephens, J. and D. PondellaI. 2002. Larval productivity of a mature artificial reef: the ichthyoplankton of King Harbor, California, 1974–1997. – ICES Journal of Marine Science 59: 102-110.

Stump, N. and L.K. Kriwoken. 2006. Tasmanian marine protected areas: Attitudes and perceptions of wild capture fishers. Ocean & Coastal Management 49: 298-307

Svane, I. and J. Petersen. 2001. On the problems of epibioses, fouling and artificial reefs, a review. Marine Ecology-Pubblicazioni Della Stazione Zoologica Di Napoli I 22: 169-188

Travisono, N. 2010. Whatever happened to the Jamestown Bridge? Wild Rhode Island. 3(1): 3.

Turpin, R. and S. Bortone. 2002. Pre- and post-hurricane assessment of artificial reefs: Evidence for potential use as refugia in a fishery management strategy. ICES Journal of Marine Science 59:S74–S82.

USACE (US Army Corps of Engineers). 2004. Waterborne Commerce of the United States. Part 1—Waterways and Harbors Atlantic Coast. Army Corps of Engineers, Institute for Water Resources, Alexandria, Virginia.

USACE (US Army Corps of Engineers). 2007. Waterborne Commerce of the United States. Part 1—Waterways and Harbors Atlantic Coast. Army Corps of Engineers, Institute for Water Resources, Alexandria, Virginia.

Valentine, P., J. Collie, R. Reid, R. Asch, V. Guida and D. Blackwood. 2007. The occurrence of the colonial ascidian *Didemnum* sp. on Georges Bank gravel habitat — Ecological observations and potential effects on groundfish and scallop fisheries. Journal of Experimental Marine Biology and Ecology 342: 179-181.

Wilhelmsson, D., T. Malm, and M.C. Öhman. 2006. The influence of offshore windpower on demersal fish. ICES Journal of Marine Science 63(5):775-784.

Wilson, K. and D. Cook. 1998. Artificial reef development: a marine protected area approach. In: Morton B (ed) 3rd International Conference on the Marine Biology of the South China Sea, Hong Kong, pp 529-539.

Workman, I., Shah, A., Foster, D., and Hataway, B. 2002. Habitat preferences and site fidelity of juvenile red snapper (*Lutjanus campechanus*). ICES Journal of Marine Science 59: 43–50.