

(401) 783-3370 Fax (401) 783-2069

PUBLIC NOTICE

This office has under consideration the application of:

Jason E. & Ruth C. Meeks 91 Old Succotash Road South Kingstown, RI 02879

for a State of Rhode Island Assent to construct and maintain: A residential boating facility consisting of a ~4' x 42' fixed timber pier extending ~31' seaward of the cited MLW mark. The facility is proposed as a touch-and-go structure and requires a 15' and 18' setback variance from 650-RICR-20-00-01 Red Book Section 1.3.1(D)(11).

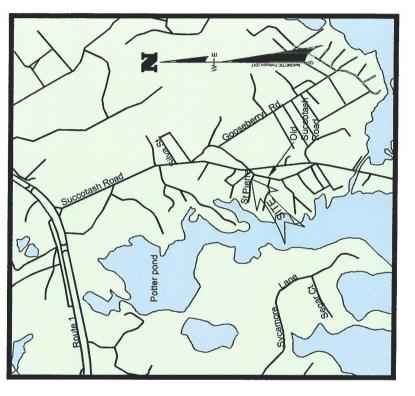
Project Location:	91 Old Succotash Road
City/Town:	South Kingstown
Plat/Lot:	81-3 / 3
Waterway:	Potter Pond, Type II

Plans of the proposed work may be seen at the CRMC office in Wakefield.

In accordance with the Administrative Procedures Act (Chapter 42-35 of the Rhode Island General Laws) you may request a hearing on this matter.

You are advised that if you have good reason to enter protests against the proposed work it is your privilege to do so. It is expected that objectors will review the application and plans thoroughly, visit site of proposed work if necessary, to familiarize themselves with the conditions and cite what law or laws, if any, would in their opinion be violated by the work proposed.

If you desire to protest, you must attend the scheduled hearing and give sworn testimony. A notice of the time and place of such hearing will be furnished you as soon as possible after receipt of your request for hearing. If you desire to request a hearing, to receive consideration, it should be in writing (with your correct mailing address, e-mail address and valid contact number) and be received at this office on or before June 12, 2021



LOCATION PLAN

SCALE: 1" = 2000'

CJ DOYLE, P.E.

COASTAL RESOURCES MANAGEMENT COUNCIL

RECEIVED

CIVIL ENGINEERING

MAILING ADDRESS
P.O. BOX 1161, HOPE VALLEY, RI
OFFICE LOCATION
1122 MAIN STREET
WYOMING, RI

PHONE (401) 491-9530 cjengine@cox.net



FRISELLA-BALCH & ASSOCIATES LAND SURVEYING

33 NORTH ROAD, SUITE C-201 PHONE (401) 783-5949 FAX (401) 783-5997 PEACE DALE, RI www.frisella.com



PROPOSED RESIDENTIAL BOATING DRAWING TITLED: **FACILITY**

LOCATED ON:

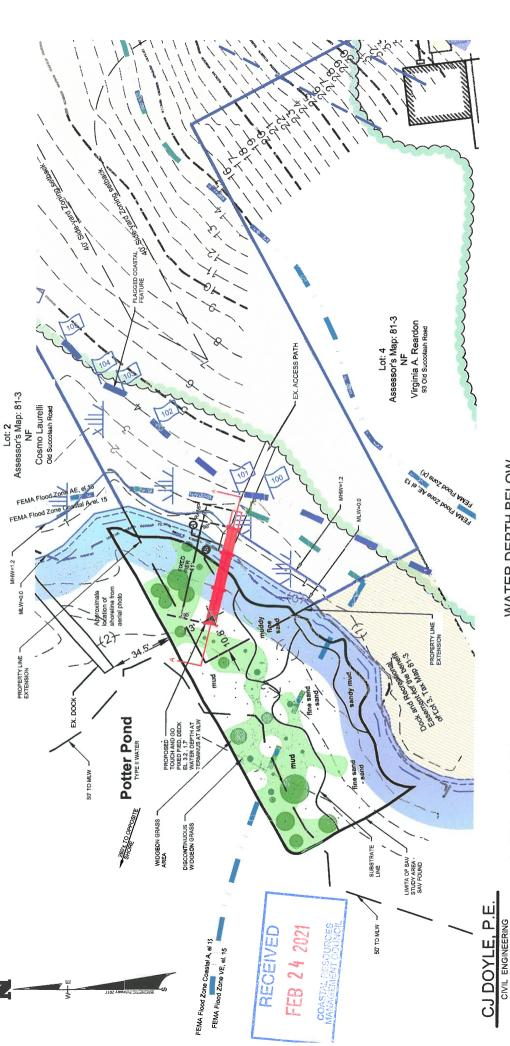
LOT: 3 OF ASSESSOR'S MAP: 81-3

OWNED BY:

JASON E. & RUTH C. MEEKS

ADDRESS: 91 OLD SUCCOTASH ROAD SOUTH KINGSTOWN, RI

DATE: JANUARY 25, 2021



FRISELLA-BALCH & ASSOCIATES

33 NORTH ROAD, SUITE C-201 LAND SURVEYING PEACE DALE, RI

P.O. BOX 1161, HOPE VALLEY, RI OFFICE LOCATION 1122 MAIN STREET

MAILING ADDRESS

PHONE (401) 783-5949 FAX (401) 783-5997

PHONE (401) 491-9530

WYOMING, RI

cjengine@cox.net

www.frisella.com

CAROLYN J. DOYLE

JEFFREY K. BALCH PROFESSIONAL LAND SURVEYOR

5078

PROFESSIONAL ENGINEER

REGISTERED

WATER DEPTH BELOW

SEAWARD

2.9'± SEAWARD HIGH TIDE

1.7'± SEAWARD LOW TIDE

PROPOSED DOCK COMPONENTS:

- A PROPOSED 4' WIDE \times 41' \pm LONG FIXED-PIER SECTION, LENGTH MEASURED ALONG CENTERLINE. RAMP TO GRADE OF 7' \pm .
- B PROPOSED 12" DIA. TIMBER PILE (MINIMUM).

PROPOSED RESIDENTIAL BOATING DRAWING TITLED: FACILITY

LOCATED ON:

LOT: 3 OF ASSESSOR'S MAP: 81-3

OWNED BY:

JASON E. & RUTH C. MEEKS

ADDRESS: 91 OLD SUCCOTASH ROAD SOUTH KINGSTOWN, RI

DATE: JANUARY 25, 2021

SCALE: 1"=40'

DESIGN STANDARDS:

- RESIDENTIAL DOCK DESIGN IN ACCORDANCE WITH TABLE 3 MINIMUM DESIGN CRITERA PICRAMP SECTION 3004. FIXED STRUCTURES INCLUDING STAIRMAYS ARE CAPABLE OF SUPPORTING 40 FSF LIVE LOAD + F10 PSF DEAD LOAD.
- FLOATING STRUCTURE CAPABLE OF SUPPORTING A UNIFORM LIVE LOAD OF 20 PSF OR A CONCENTRATED LOAD OF 400 LBS.
- VESSEL INFORMATION:

 OWER WITH PRICADES BOAT OF UNSPECIFED SIZE AND TIPE. NO MARINE TOLETS

 OWER WITH PRICADES BOAT OF UNSPECIFED SIZE AND TIPE. NO MARINE TOLETS

 OWER WITH PRICADES OF THE VESSEL. NO COMMERCIAL FISHING VESSELS SHALL UNLIAD ON DOCK.

WINTER SEASCN STORAGE:

ONTHER SEASCN STORAGE:

NUMBER SEASCN STORAGE.

NUMBER SEASON STORAGE.

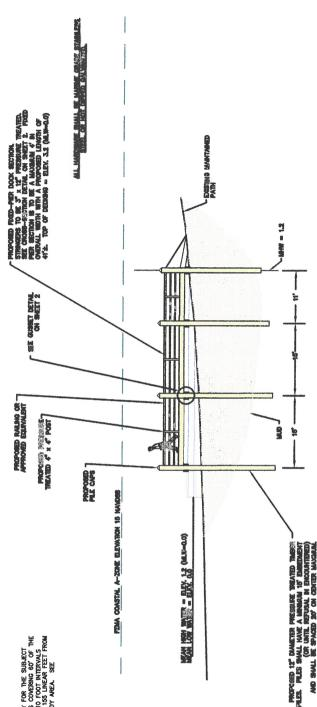
NUMBER SEASON STORAGE.

NUMBER STORAGE.

NUMBER SEASON STORAGE.

NUMBER ON STERBINK AREAG.

ECOTONES, INC. COMPLETED A SUBMERGED AQUATIC VEGETATION SURVEY FOR THE SUBJECT PROPERTY ON JULY 16, 2020. ECOTONES ESTABLEDED TRANSECT LINES OUTSMER 60F OF THE PROPERTYS MATER FROWTAGE. SURVEY PLOTS WERE ESTABLISHED AT 10 FOOT INTERVALS PERPENDICULAR TO THE SHORELINE ALONG EACH TRANSECT, EXTENDING 155 LINEAR FEET FROM THE SHORELINE. SAV (MIDGEON GRASS) WAS OBSERVED WITHIN THE STUDY AREA, SEE ECOTONES REPORT.



CJ DOYLE, P.E.

FEB 24 2021

CIVIL ENGINEERING

MAILING ADDRESS P.O. BOX 1161, HOPE VALLEY, RI OFFICE LOCATION 1122 MAIN STREET WYOMING, RI

PHONE (401) 491-9530 cjengine@cox.net



PROPOSED RESIDENTIAL BOATING DRAWING TITLED: **FACILITY**

LOCATED ON:

LOT: 3 OF ASSESSOR'S MAP: 81-3

OWNED BY:

JASON E. & RUTH C. MEEKS ADDRESS: 91 OLD SUCCOTASH ROAD

DATE: JANUARY 25, 2021

SOUTH KINGSTOWN, RI

SCALE: 1"=20'