

State of Rhode Island Coastal Resources Management Council Oliver H. Stedman Government Center 4808 Tower Hill Road, Suite 3 Wakefield, RI 02879-1900

(401) 783-3370 Fax (401) 783-2069

PUBLIC NOTICE

	File Number: 2021-03-068 Date: Ma	Date: May 10, 2021
--	-----------------------------------	--------------------

This office has under consideration the application of:

Janine V. Calise Trust c/o Robert Calise 51 Searidge Drive Narragansett, RI 02874

for a State of Rhode Island Assent to construct and maintain: a residential boating facility consisting of a 4ft x 60ft fixed pier, a 28ft aluminum ramp and a 150 sq ft terminal float with float lift. The facility is proposed to extend 50ft beyond mean low water to achieve a depth of 6 ft at its terminus.

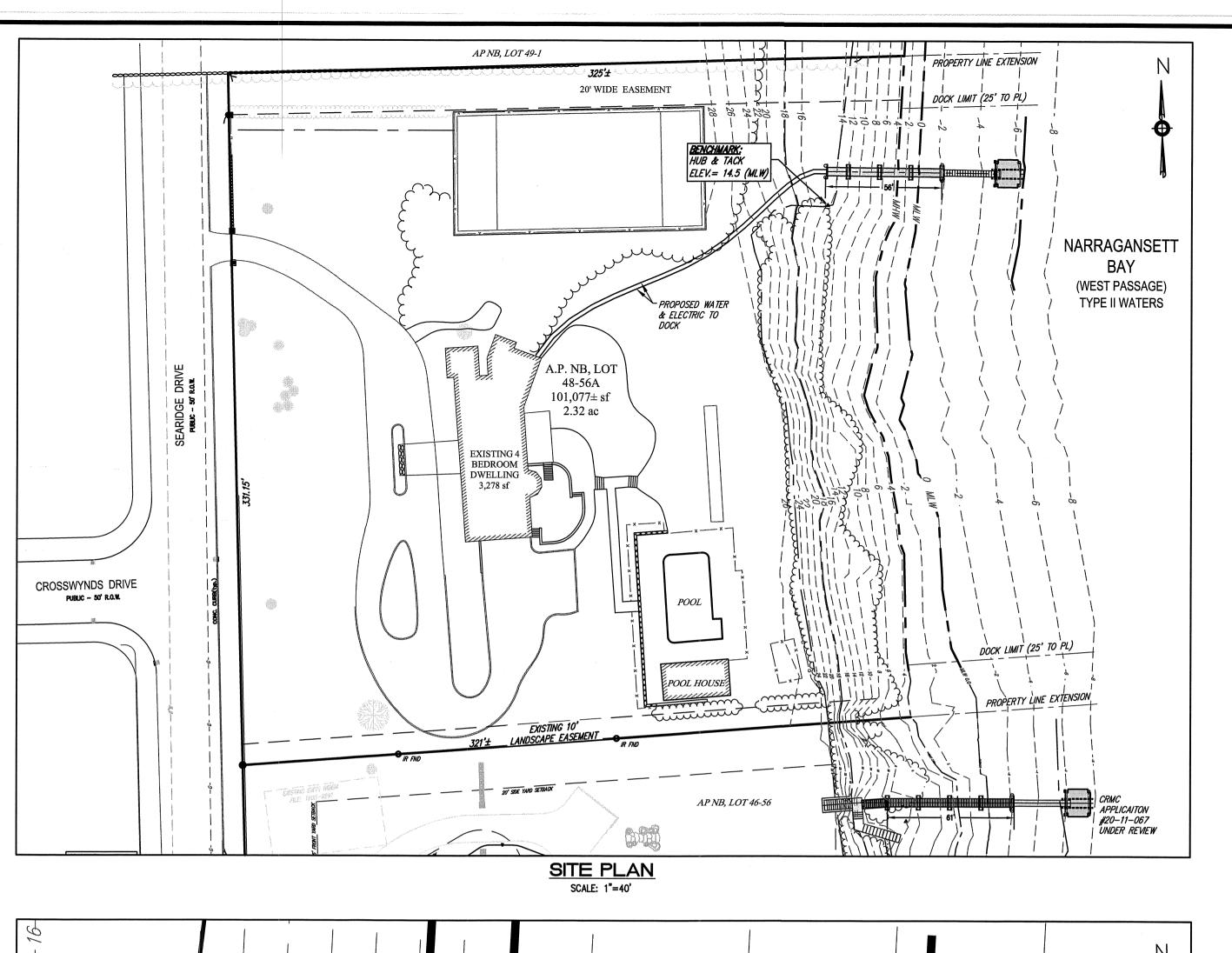
Project Location:	51 Sea Ridge Drive
City/Town:	Narragansett
Plat/Lot:	N-B / 48-56 -A
Waterway:	Narragansett Bay

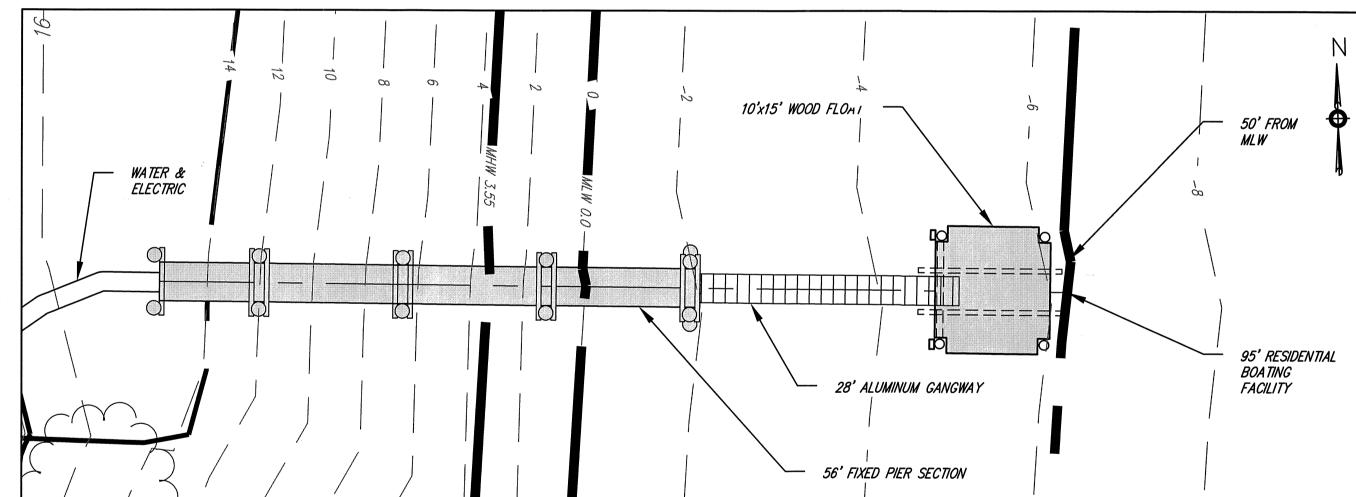
Plans of the proposed work may be seen at the CRMC office in Wakefield.

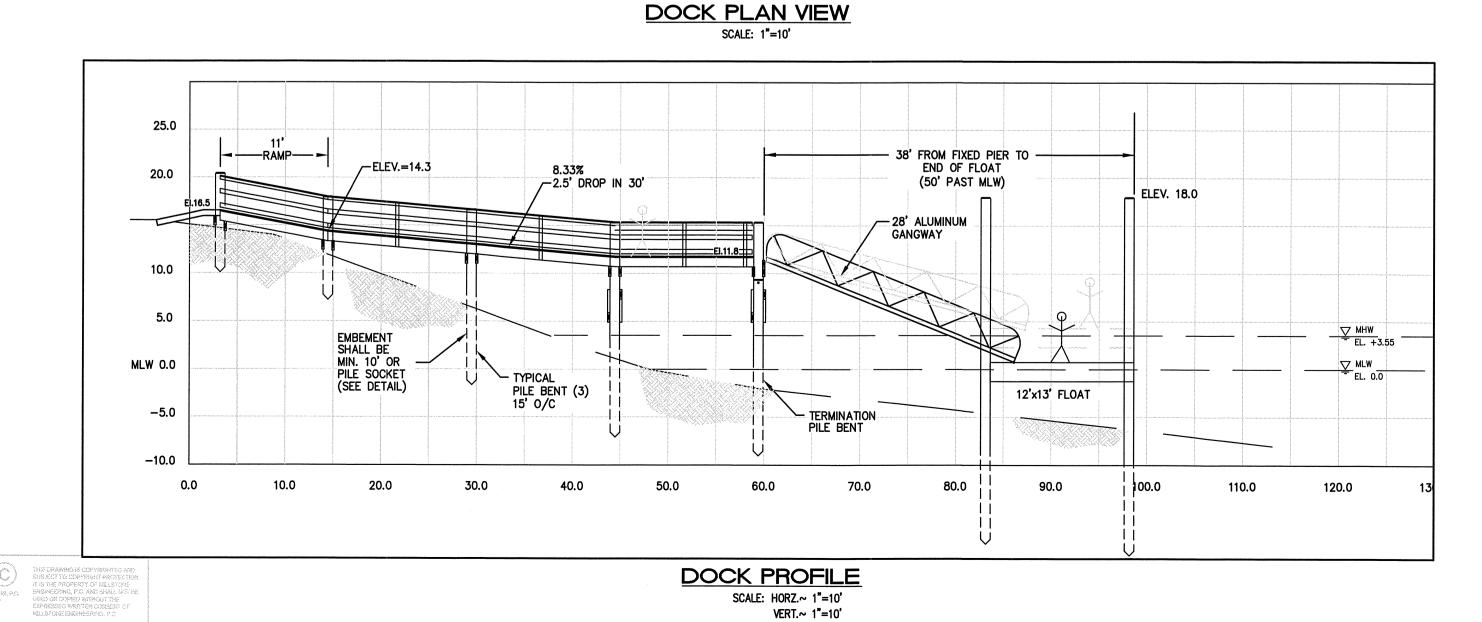
In accordance with the Administrative Procedures Act (Chapter 42-35 of the Rhode Island General Laws) you may request a hearing on this matter.

You are advised that if you have good reason to enter protests against the proposed work it is your privilege to do so. It is expected that objectors will review the application and plans thoroughly, visit site of proposed work if necessary, to familiarize themselves with the conditions and cite what law or laws, if any, would in their opinion be violated by the work proposed.

If you desire to protest, you must attend the scheduled hearing and give sworn testimony. A notice of the time and place of such hearing will be furnished you as soon as possible after receipt of your request for hearing. If you desire to request a hearing, to receive consideration, it should be in writing (with your correct mailing address, e-mail address and valid contact number) and be received at this office on or before
June 10, 2021 .







CONSTRUCTION NOTES:

- 1. ALL CONSTRUCTION METHODS SHALL MEET APPLICABLE BUILDING CODES.
- ALL PILES TO BE CLASS "B" SYP-2.5 CCA. W/ STEEL DRIVING TIPS.
 CROSS BRACES ON FIXED PIER SHALL BE SYP-2.5 CCA.
 ALL FIXED PIER STRINGERS, CLAMP HEADERS, AND DECKING SHALL BE SYP #2 SR-1.0 CCA.
- ALL HARDWARE TO BE A307 HDG STEEL.
 WOODEN PILES SHALL BE DRIVEN A MIN. OF 10' EMBEDMENT, IF REFUSAL IS ENCOUNTERED W/ LESS THAN 10' OF EMBEDMENT PILE SOCKETS SHALL BE USED (SEE DETAIL)
- 7. VERTICAL DATUM: MLW
 8. CONTRACTOR TO RUN WATER AND ELECTRIC TO END OF FIXED PIER

FLOOD NOTE:

A PORTION OF THE SITE LIES WITHIN A SPECIAL FLOOD HAZARD ZONE:

MLLW = -0.13

VELOCITY ZONE ~ V16 (NAVD 88) FLOOD BOUNDARY SHOWN WAS TAKEN FROM FIRM MAP, TOWN OF NARRAGANSETT, RHODE ISLAND, WASHINGTON COUNTY, COMMUNITY MAP NUMBER 44009C0206J, DATED OCTOBER 16, 2013.

ELEV. 16 (NAVD88) CONVERTS TO ELEVATION 17.91 (MLW)

NOAA / NOS

TIDAL DATUMS: INTERPOLATED FOR SITE

MLLW = -2.04

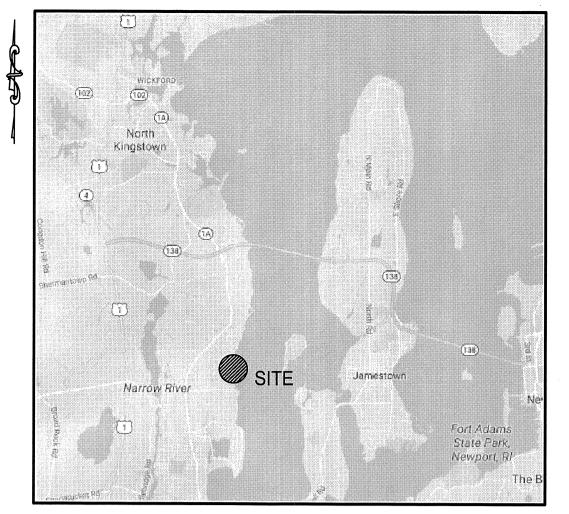
MHW = 1.64 MHW = 3.55 NAVD88 = 0 NAVD88 = 1.91 MLW = -1.91 MLW = 0.00 ABU

EXIST

EDG

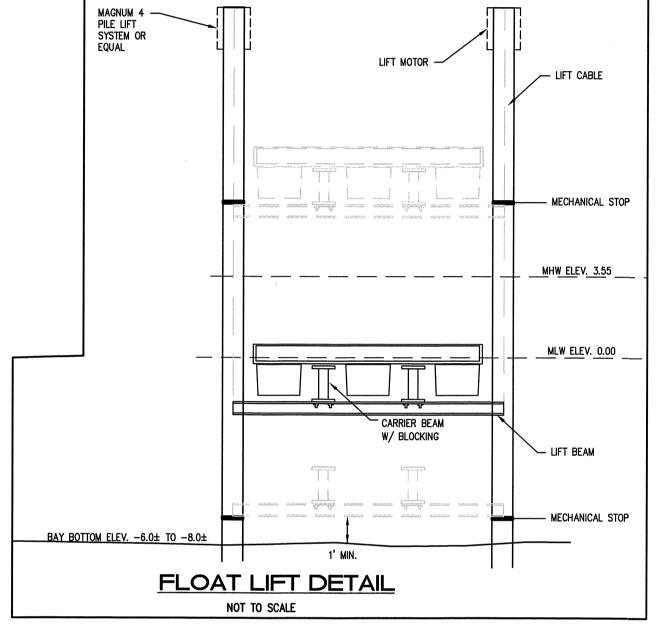
LEGEND:

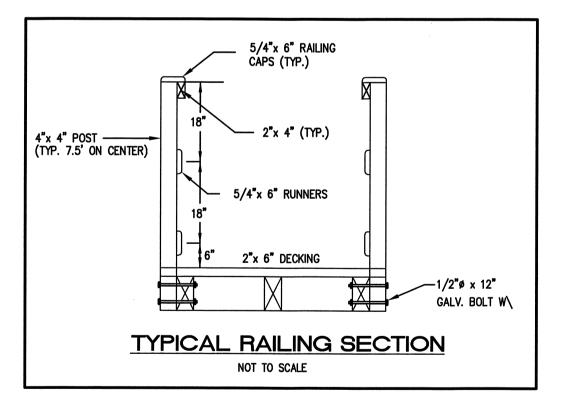
SUBJECT PROPERTY LINE
ABUTTING PROPERTY LINE
EXISTING CONTOURS
EDGE OF VEGETATION
TIDE LINE

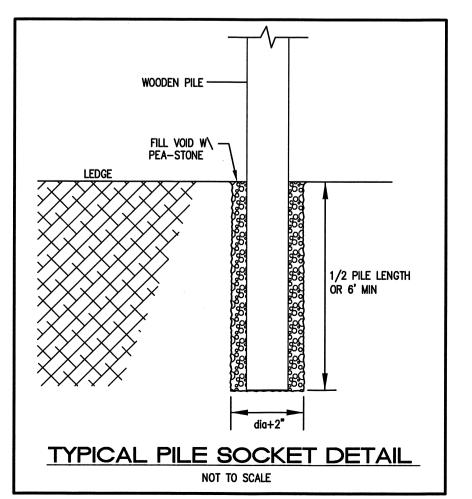


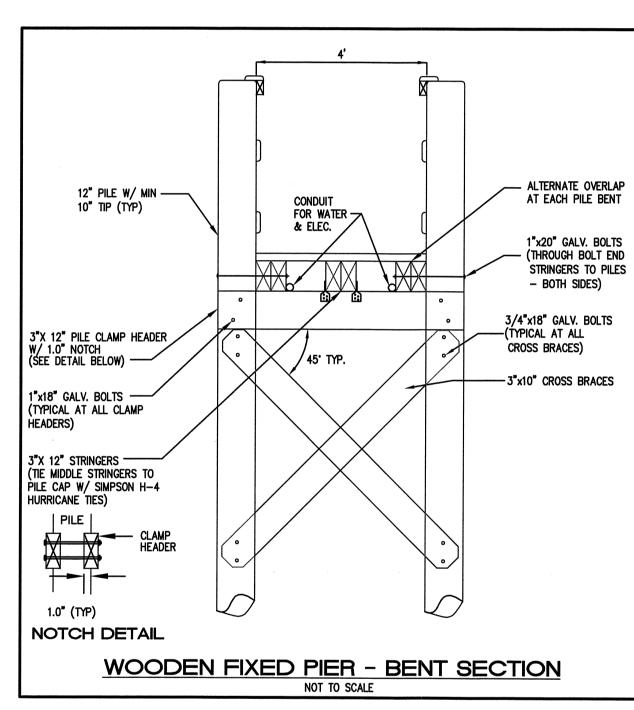
LOCATION MAP

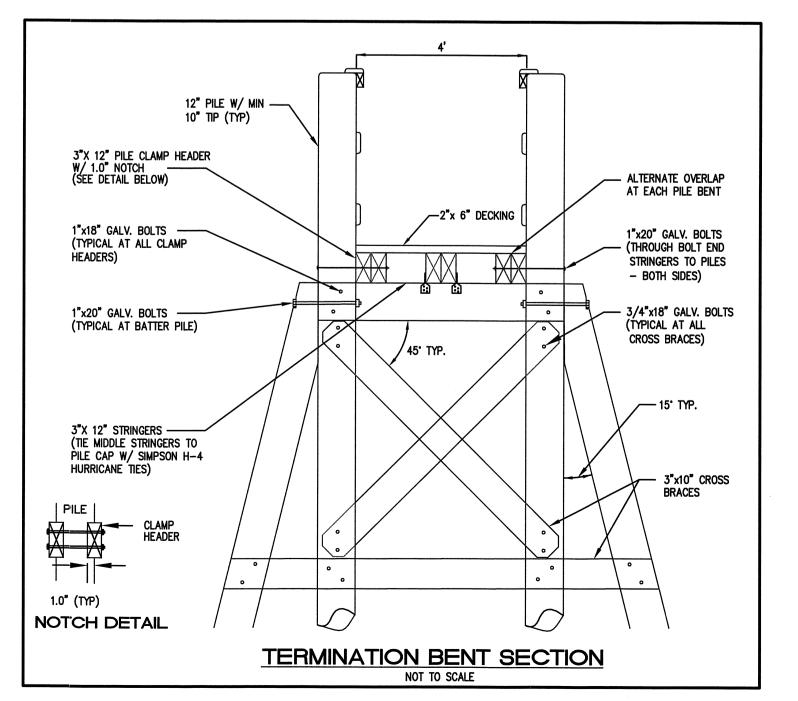
NOT TO SCALE

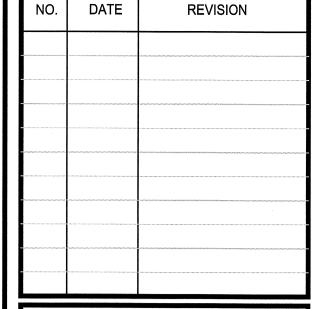


















SITE PLAN

NEW CRMC RESIDENTIAL BOATING FACILITY APPLICAITON

A.P. N/B, LOT 48-56A 51 SEARIDGE DRIVE NARRAGANSETT

PREPARED FOR: ROBERT CALISE

SCALE: AS NOTED MARCH 2021

Drawn By:	MJV
Checked By:	JCH
Sheet	
	RECEIVED
	MARCH 15, 202
	COASTAL RESOURCES
	of 1

FILE NO.: 20.393.586