(401) 783-3370 Fax (401) 783-2069

## **PUBLIC NOTICE**

File Number:	2024-03-059	Date:	April 25, 2024	
This office has	under consideration the application of:			

## Jacqueline Slater 9 Shadow Farm Way Wakefield, RI 02879

for a State of Rhode Island Assent to construct and maintain: A Residential Boating Facility consisting of a 4x75' fixed pier to a 3x24' ramp to a 8x8.75' float with two tie-off piles, extending to 50' beyond Mean Low Water (MLW).

Project Location:	78 Point Road
City/Town:	Portsmouth
Plat/Lot:	Plat 21, lot 94
Waterway:	Blue Bill Cove

Plans of the proposed work can be requested at <a href="mailto:Cstaffl@crmc.ri.gov">Cstaffl@crmc.ri.gov</a>.

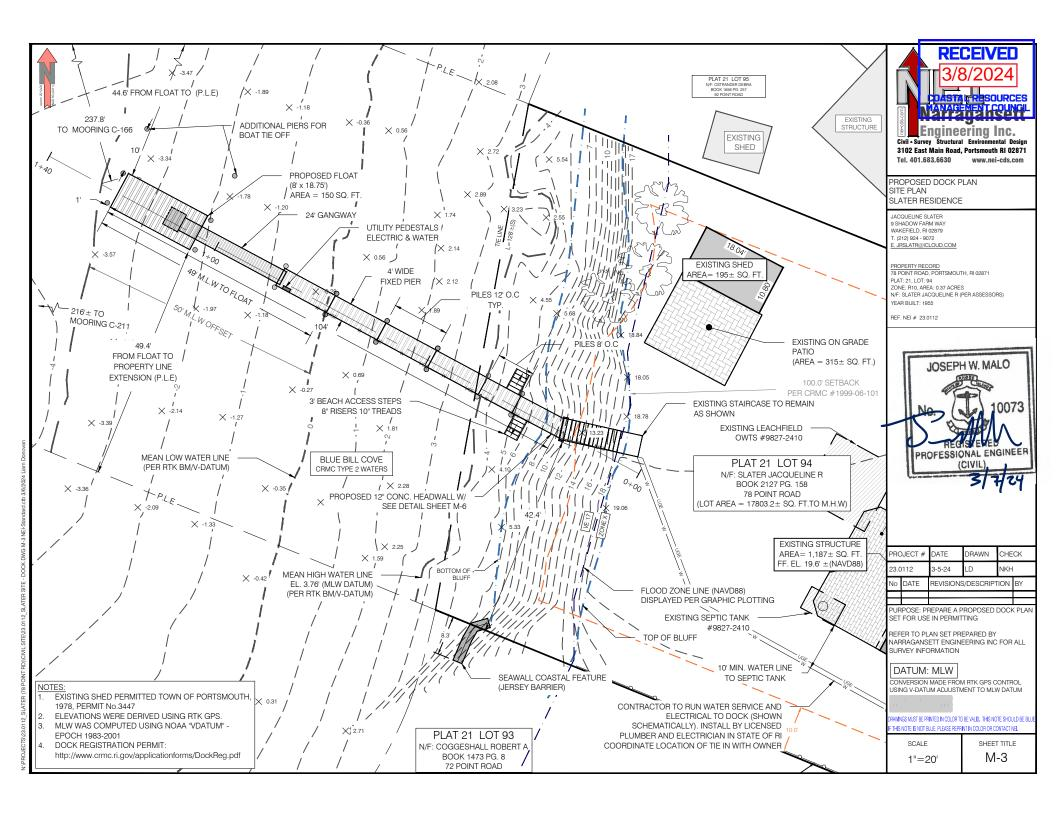
In accordance with the Administrative Procedures Act (Chapter 42-35 of the Rhode Island General Laws) you may request a hearing on this matter.

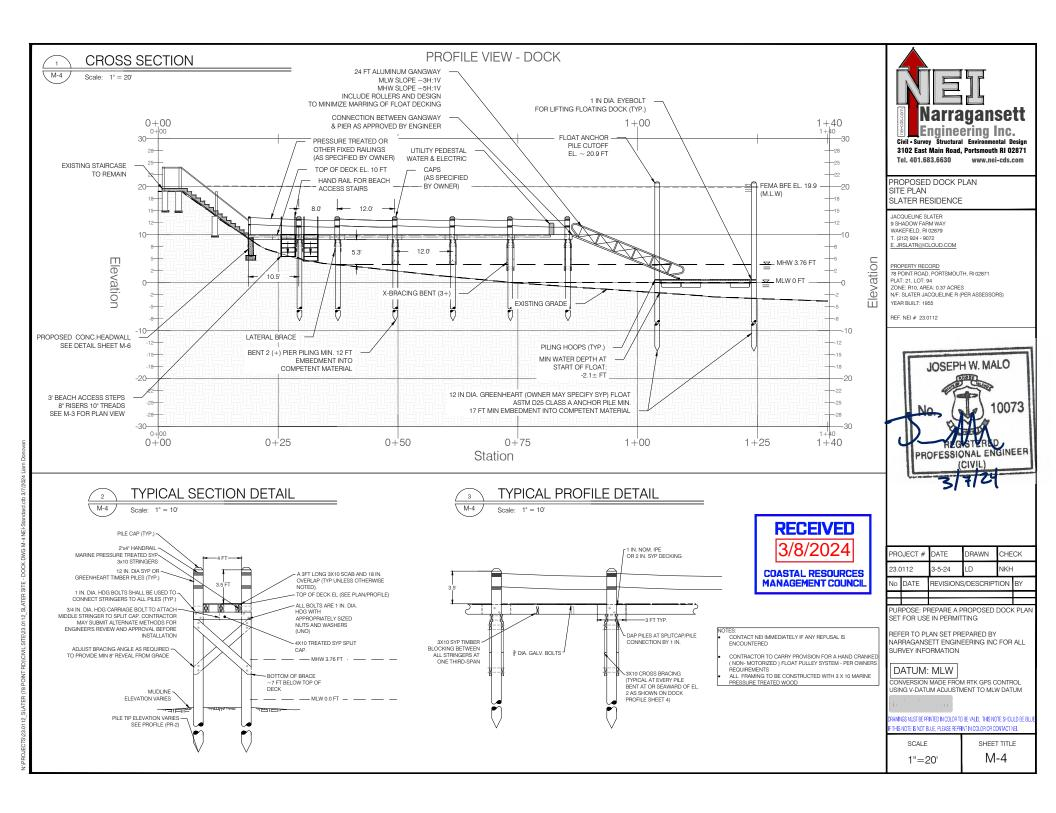
You are advised that if you have good reason to enter protests against the proposed work it is your privilege to do so. It is expected that objectors will review the application and plans thoroughly, visit site of proposed work if necessary, to familiarize themselves with the conditions and cite what law or laws, if any, would in their opinion be violated by the work proposed.

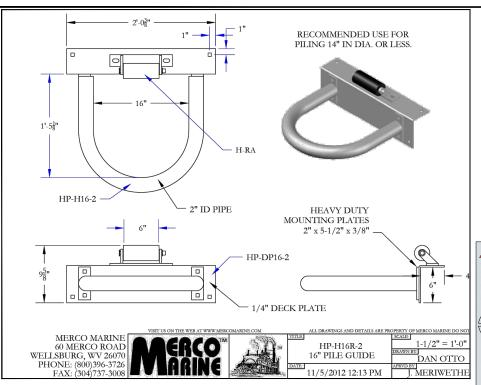
If you desire to protest, you must attend the scheduled hearing and give sworn testimony. A notice of the time and place of such hearing will be furnished you as soon as possible after receipt of your request for hearing. If you desire to request a hearing, to receive consideration, it should be in writing (with your correct mailing address, e-mail address and valid contact number) and be received at this office on or before

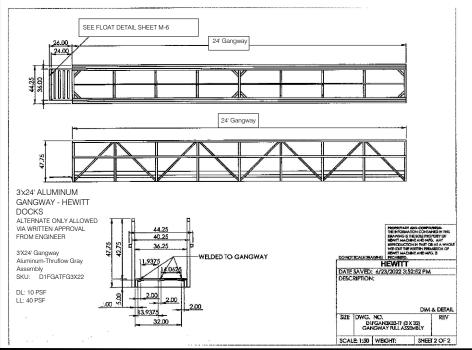
May 25, 2024

Please email your comments/hearing requests to: <a href="mailto:cstaffl@crmc.ri.gov">cstaffl@crmc.ri.gov</a>; or mail via USPS to: Coastal Resources Management Council; O. S. Government Center, 4808 Tower Hill Road, Rm 116; Wakefield, RI 02879.

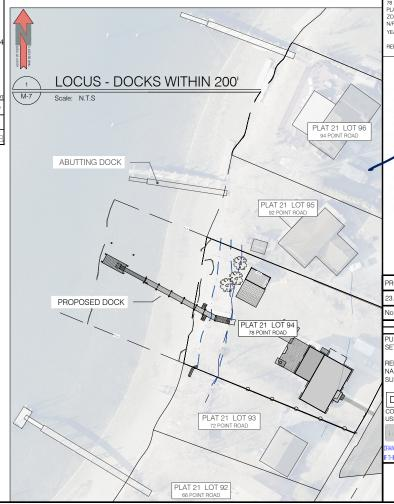








Min. pile tip diameter	10"	Maximum fetch for residential dock	< 4 miles
Min. pile butt diameter	12"	Minimum stringer/Joist	3" x 10"
Residential minimum float pile embedment	17 feet	Minimum through bolt hardware diameter – hot dipped galvanized	1" unless specified otherwise
Residential minimum peir pile embedment	10 - 12 feet	Minimum cross bracing	3" x 10"
Residential deck load	40 PSF LL 400 LB concentrated	Minimum lag bolt diameter	3/4"
Min float freeboard *including LL and DL	12"	Minimum water depth at the terminus of recreational boating facilities	24" MLW
		Required datum	MLW
Design wind loads	wind gust based on 50 year return and natural period of 60 seconds	Min pile cut off	V zone elevation + float freeboard + 1'
Wave conditions (min)	All fixed and floating structure designed for a 3' minimum		





EXISTING CONDITIONS PLAN SLATER RESIDENCE

JACQUELINE SLATER 9 SHADOW FARM WAY WAKEFIELD, RI 02879 T. (212) 924 - 9072 E. JRSLATR@ICLOUD.COM

PROPERTY RECORD
78 POINT ROAD, PORTSMOUTH, RI 02871
PLAT: 21, LOT: 94
ZONE: R10, AREA: 0.37 ACRES
N/F: SLATER JACQUELINE R (PER ASSESSORS)
YEAR BUILT: 1955

REF. NEI # 23.0112



	PROJECT #		DATE	DRAWN	CHECK	
9	23.0112		3-5-24	LD	NKH	
	No	DATE	REVISIONS/DESCRIPTI			BY
4						

PURPOSE: PREPARE A PROPOSED DOCK PLAN SET FOR USE IN PERMITTING

REFER TO PLAN SET PREPARED BY NARRAGANSETT ENGINEERING INC FOR ALL SURVEY INFORMATION

DATUM: MLW

CONVERSION MADE FROM RTK GPS CONTROL USING V-DATUM ADJUSTMENT TO MLW DATUM

CRAWINGS MUST BE PRINTED IN COLOR TO BE VALID. THIS NOTE SHOULD BE BLU F THIS NOTE IS NOT BLUE, PLEASE REPRINT IN COLOR OR CONTACT NEI.

SCALE

SHEET TITLE M-7