
## **EXHIBIT 24**

<b>ESS Visual Simulation Existing</b>	Conditions, Aquaculture Lease	Boundary, Segar Cove 6/29/18
---------------------------------------	-------------------------------	------------------------------






Source: ESS Photograph, June 29, 2018 © 2020 ESS Group, Inc. View from Latham Property – Prospect Road Existing Conditions






Source: ESS Photograph, June 29, 2018 © 2020 ESS Group, Inc. View from Latham Property – Prospect Road Visual Simulation of Proposed Aquaculture Lease Boundary





Source: ESS Photograph, June 29, 2018 © 2020 ESS Group, Inc. View from Cooney Property – Segar Court Existing Conditions





Source: ESS Photograph, June 29, 2018 © 2020 ESS Group, Inc. View from Cooney Property – Segar Court Visual Simulation of Proposed Aquaculture Lease Boundary





Source: ESS Photograph, June 29, 2018 © 2020 ESS Group, Inc. View from Hunt Property – Segar Court Existing Conditions





Source: ESS Photograph, June 29, 2018 © 2020 ESS Group, Inc. View from Hunt Property – Segar Court Visual Simulation of Proposed Aquaculture Lease Boundary